Ordinance adding annexed areas to City Council District 1 and District 3.

WHEREAS, the City of Corpus recently annexed territory pursuant to City Ordinances # 033496 and 033533;

WHEREAS, the City of Corpus Christi's recently disannexed territory (Ord #033534 & Ord #032720) is removed from the assigned single-member council district by operation of law; and

WHEREAS, there remains annexed unpopulated territory within the City limits that must be assigned to an existing single-member council district; and

WHEREAS, Article II, Section 1(a) of the City Charter requires that such adjustment to the single-member council districts occur prior to the next general election, which is scheduled to occur in November 2026;

NOW THEREFORE, BE IT ORDAINED BY THE CITY COUNCIL OF THE CITY OF CORPUS CHRISTI, TEXAS, THAT:

Section 1. The City Council specifically finds that the foregoing statements included in the preamble of this ordinance are true and correct and adopts such findings for all intents and purposes related hereto.

Section 2. The boundary of the existing Single-Member Council District #1 for the City of Corpus Christi is hereby amended to add the areas annexed by City Ordinance #033533 as depicted on the maps attached hereto as **EXHIBIT A, EXHIBIT B, and EXHIBIT C**.

Section 3. The boundary of the existing Single-Member Council District #3 for the City of Corpus Christi is hereby amended to add the areas annexed by City Ordinance #033496, as depicted on the map attached hereto as **EXHIBIT D**.

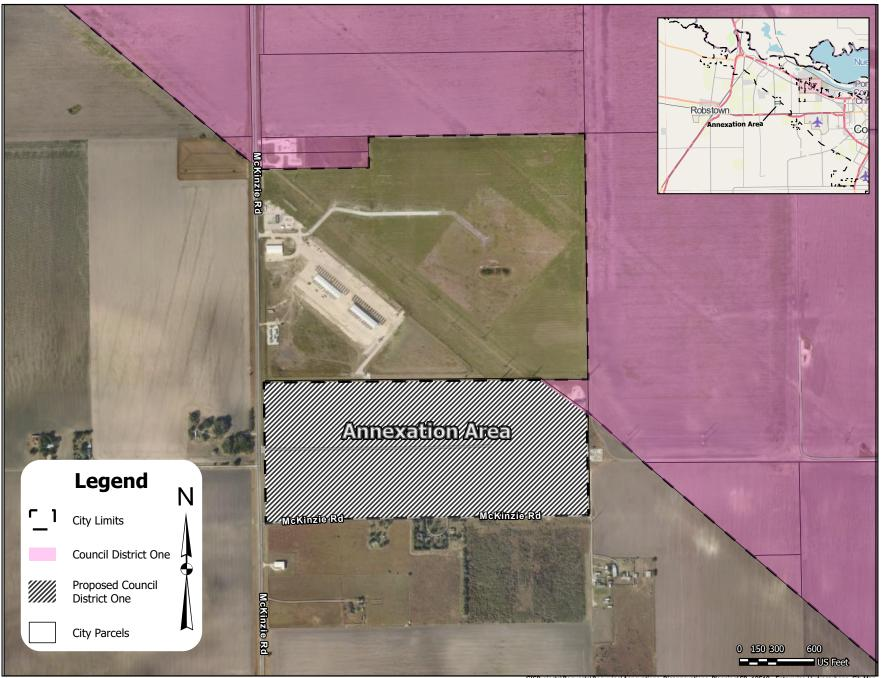
Section 4. This Ordinance shall take and be given effect immediately upon passage.

Introduced and voted on the	_day of		, 2025.
PASSED and APPROVED on the	day of		, 2025.
		ATTEST:	

Paulette Guajardo, Mayor

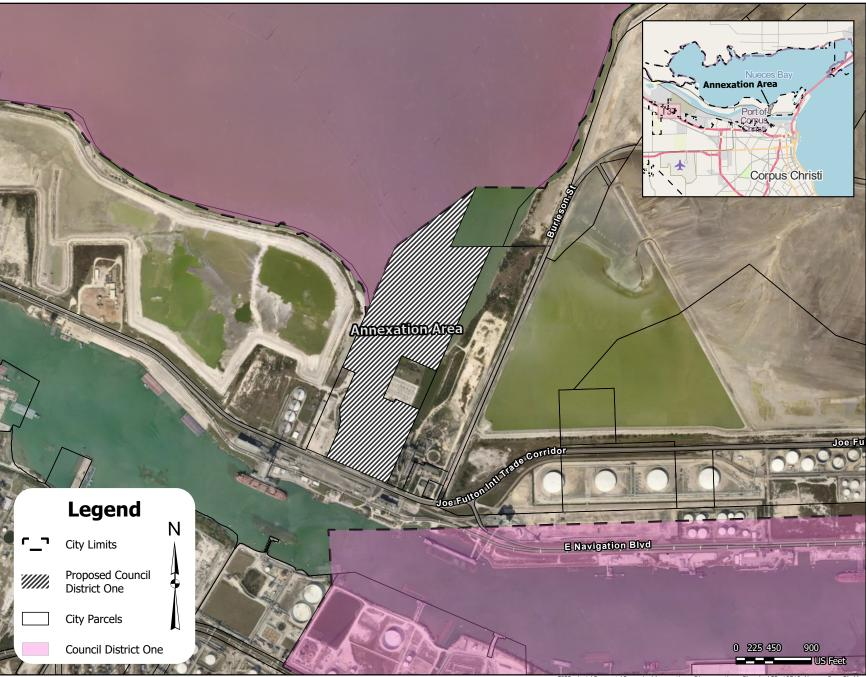
Rebecca Huerta, City Secretary

EXHIBIT A



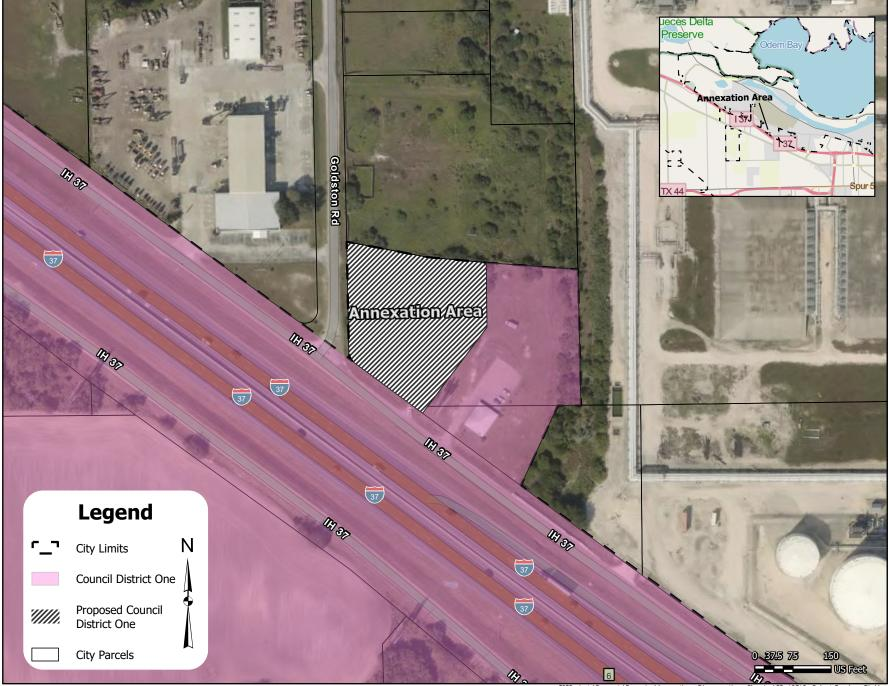
GISProjects\Requests\Recurring\Annexations_Disannexations_Planning\SR_18519 _Enterprise Hydrocarbons_CityMap

EXHIBIT B



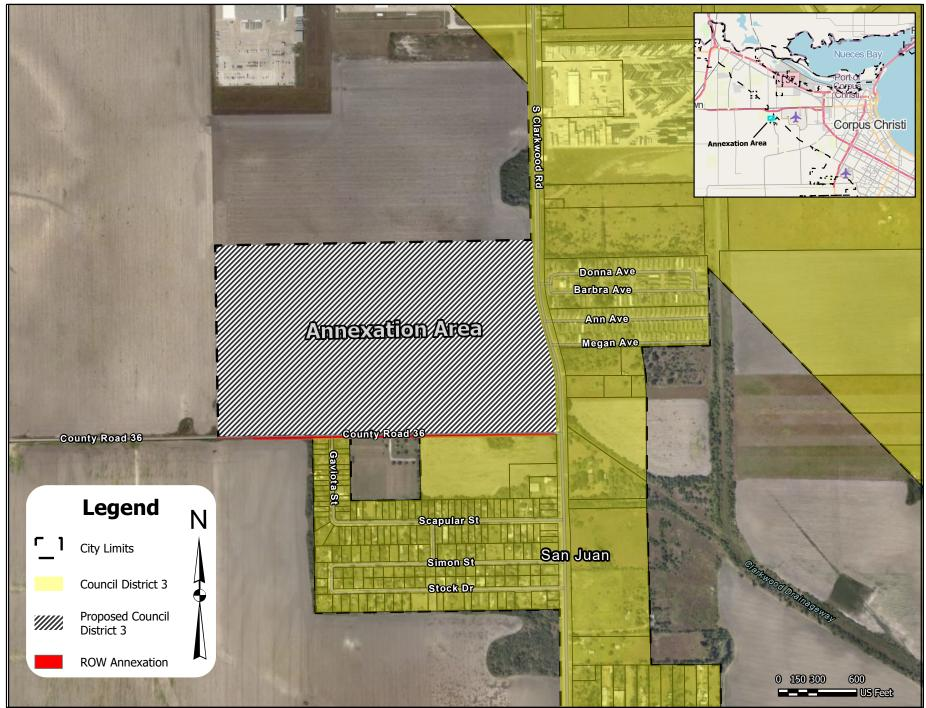
GISProjects\Requests\Recurring\Annexations_Disannexations_Planning\SR_18519_Nueces Bay_CityMap

EXHIBIT C



GISProjects\Requests\Recurring\Annexations Disannexations Planning\SR 18519 Robert Sanchez CityMap

EXHIBIT D



GISProjects\Requests\Recurring\Annexations Disannexations Planning\SR 18568 Clarkwood Estates CityMap