Date: 07.17.2024



## **Final Report - Approved**

## Application No. PL8335

Description : Address : Record Type : PLAT Document Filename : Lot 43 and 44, Block D, Lexington Plaza\_Utility.pdf

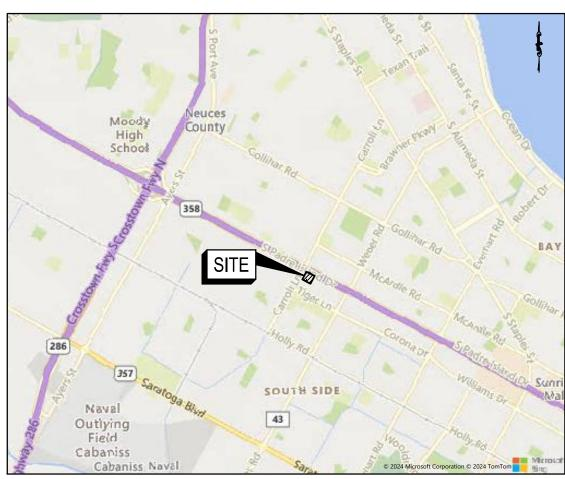
Comment Author Contact Information:

Author Name	Author Email	Author Phone No.:	
Melanie Barrera	Melanieb2@cctexas.com	361-826-3254	

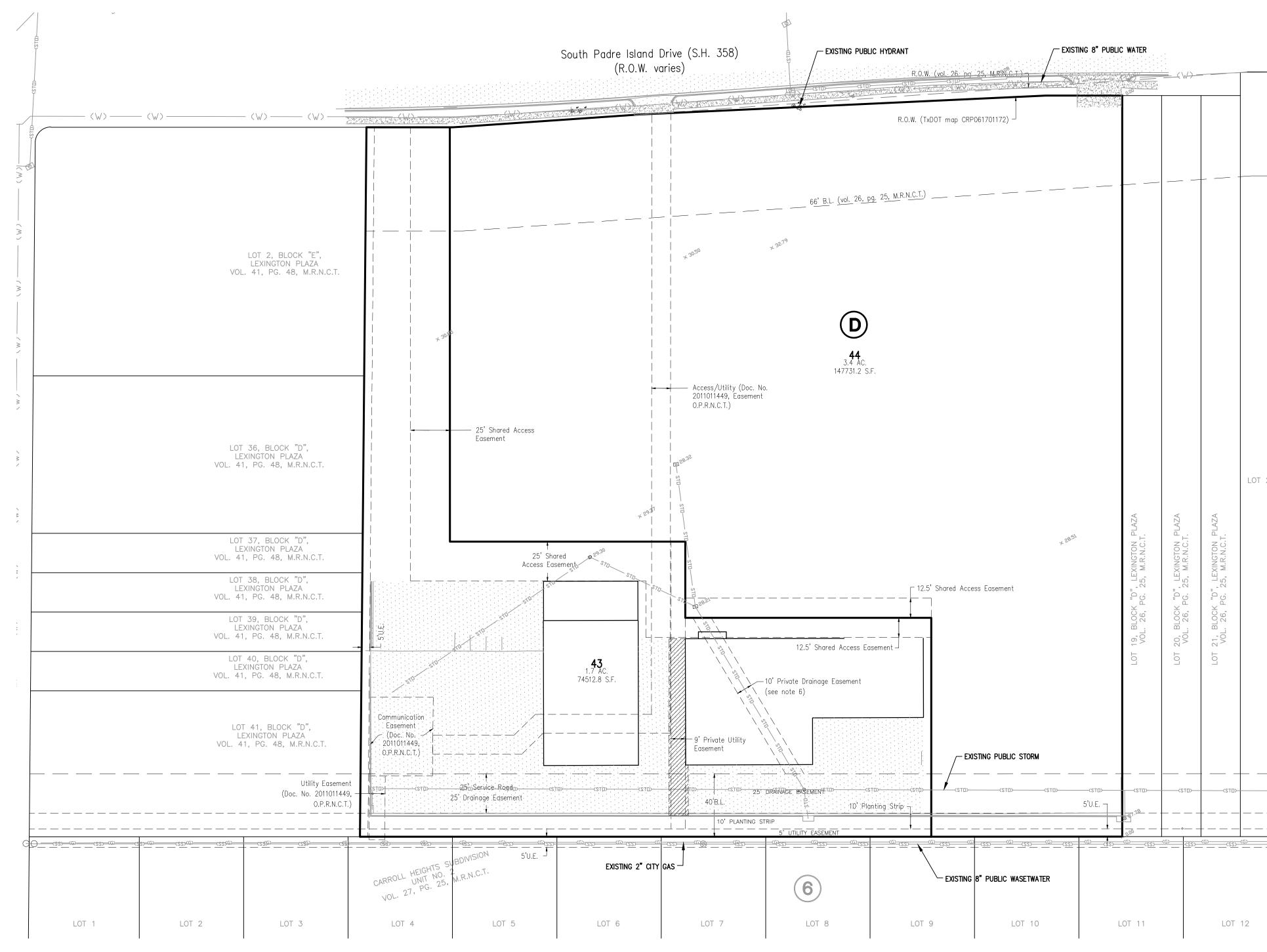
**General Comments** 


## Corrections in the following table need to be applied before a permit can be issued

Comment ID	Page Reference	Annotation Type	Author : Department	Status	Review Comments
16	UTILITY PLAN	Note	Melanie Barrera : DS	Closed	no public improvements are needed for recordation



LOCATION MAP SCALE: 1" = 5,000'





EX. SANITARY SEWER MANHOLE

SS

	<del>{\}</del>		~				
		_					
)T 22	LOT 23	S LOT	24	LOT	25	LOT	26 107
			2 1	201	10	201 2	
(STI		(STD)	6	STD>		(STD)	(STD)
	<u>+</u>	+					- +
(22)	<u>-(G)</u> (S	<u></u>	(22)	(G)-	-69-	<u> </u>	<u>(G)-</u> (G)-
					(33)		
		LOT	13		(33)		LOT 14

## PLAT UTILITY EXHIBIT

FOR LOT 43 AND LOT 44, BLOCK D, LEXINGTON PLAZA BEING A REPLAT OF LOT 42, BLOCK D, AS SHOWN ON THE PLAT RECORDED IN VOLUME 41, PAGE 48, MAP RECORDS NUECES COUNTY, TEXAS. AND LOTS 2 THRU 18, BLOCK D, AS SHOWN ON THE PLAT RECORDED IN VOLUME 26, PAGE 25, MAP RECORDS NUECES COUNTY, TEXAS.

