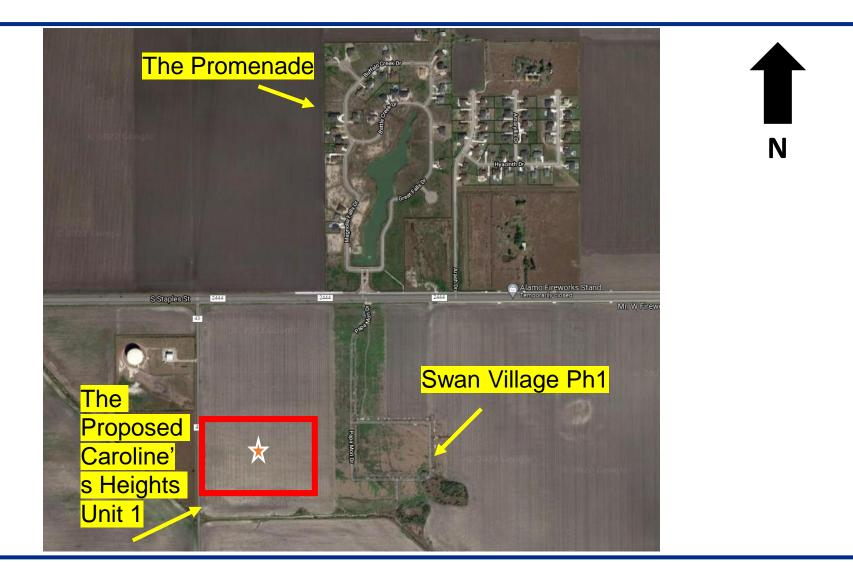
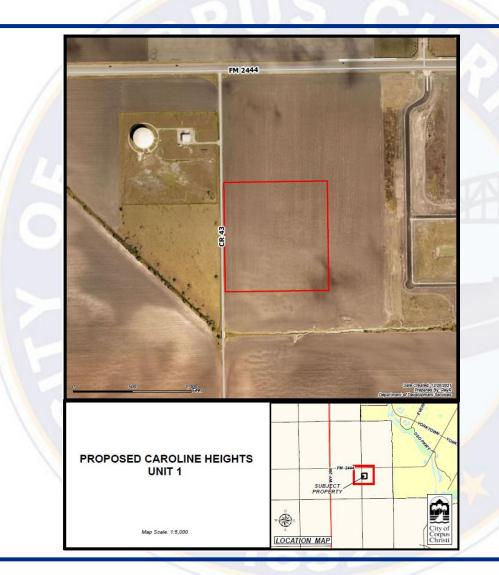
Agreement with Cypress Point Capital, LLC For a Water Arterial Transmission & Grid Main for Caroline's Heights Unit 1

Aerial Overview



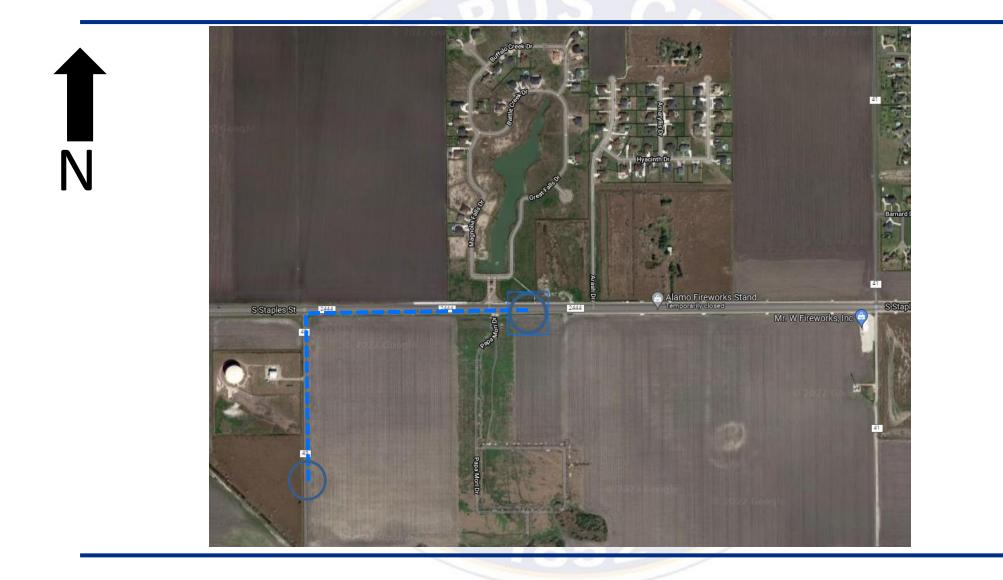
Location Map



The proposed Caroline's Heights Unit 1 subdivision will be located on FM 2444 on CR 43 as depicted in RED.

Ν

Proposed Improvements



Trust Fund Balance as of January 31, 2022

Main Trust	Main Trust	Sanitary Sewer Trunk System Trust	Collection Line Trust
lot & acreage fees	pro-rata fees	lot & acreage fees	pro-rata fees
75% surcharge	25% surcharge	75% surcharge	25% surcharge
4030-209010	4030-209020	4220-250410	4220-250420
26,991.92	16,532.66	294,870.45	52,122.56

Funding in the amount of \$79,036.81 is transferred from Water Distribution Main Trust and \$76,510.32 is transferred from the Sewer Trunk System Trust to reimburse the Developer \$471,448.10 as per agreement. If approved by Council, the updated balance would be a total of \$390,517.59 after project is obligated.



Recommendation

Approval

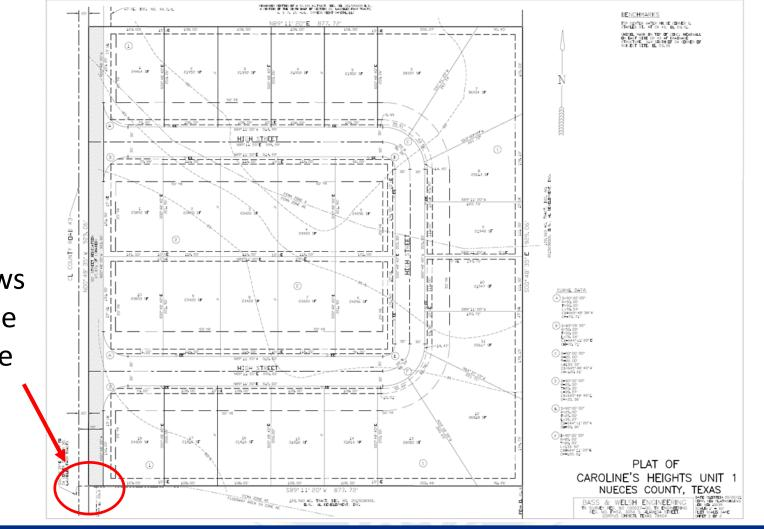
The request submitted by the applicant is in accordance with UDC 8.5.1.C.



Plat

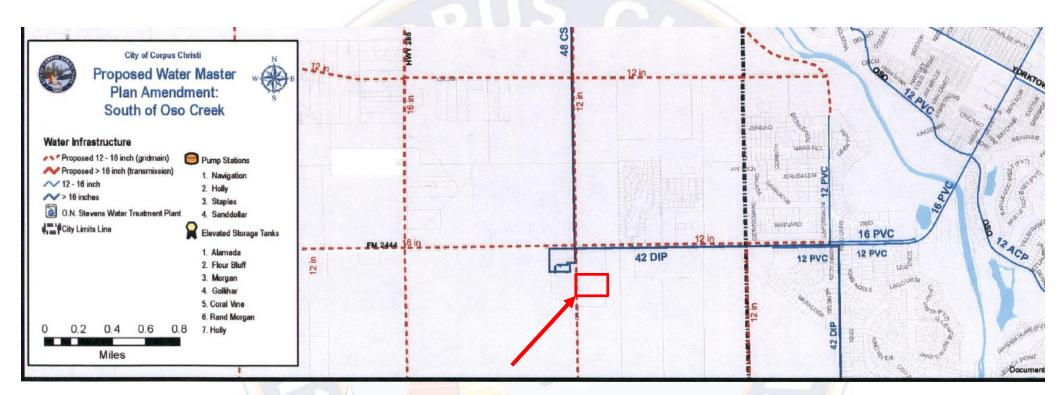
<form><form><form><form><form><form><form><form><form><form><form><form></form></form></form></form></form></form></form></form></form></form></form></form>		NOTES	NOTES CONTINUED
<form><form><form><form><form></form></form></form></form></form>		 The redshifts water for the storm water reader from the property is the osc creek the tops has not classified the advance for the cost of the sec or the storm the redshifts at a contractional storm of the storm of the second storm of the second storm the tops has a storm of the storm of the second storm of the second storm of the second storm of the storm of the second s	16. PRIVATE DRIVENANS AND DELEGITS SHALL BE INSTALLED BY THE SUBDIVISION DRIEGHTER ON HIMEDWARES, NAEDED COUNTY POULD WORKS DEVETTION TALL HERDE AND APPROVE THE DRIVENANS IN ACCOUNTING TO THE CONSTRUCTION FLANKS OF DRIVENESS HERDETS WITH THE DRIVENANS IN ACCOUNTING TO THE CONSTRUCTION FLANKS OF DRIVENESS HERDETS WITH THE DRIVENANS IN ACCOUNTING TO THE CONSTRUCTION FLANKS OF DRIVENESS HERDETS WITH THE DRIVENANS IN ACCOUNTING TO THE CONSTRUCTION FLANKS OF DRIVENESS HERDETS WITH THE DRIVENANS IN ACCOUNTING TO THE CONSTRUCTION FLANKS OF DRIVENESS HERDETS WITH THE DRIVENANS IN ACCOUNTING TO THE CONSTRUCTION FLANKS OF DRIVENESS HERDETS WITH THE DRIVENANS IN ACCOUNTING TO THE CONSTRUCTION FLANKS OF DRIVENESS HERDETS WITH THE DRIVENANS IN ACCOUNTING TO THE DRIVEN AND APPROVE THE DRIVENANS IN ACCOUNTING TO THE DRIVENANS OF DRIVENS HERDETS WITH THE DRIVENANS IN ACCOUNTING TO THE DRIVENANS OF DRIVENS HERDETS WITH THE DRIVENANS IN ACCOUNTING TO THE DRIVENANS OF DRIVENS HERDETS WITH THE DRIVENANS IN ACCOUNTING TO THE DRIVENANS OF DRIVENANS HERDETS WITH THE DRIVENANS IN ACCOUNTING THE DRIVENANS OF DRIVENANS HERDETS WITH THE DRIVENANS APPROVED THE DRIVENANS APPROVED ACCOUNTING THE DRIVENANS APPROVED TO THE
<form><form><form><form><form><form><form><form><form><form><form><form><form><form><form><form><form><form></form></form></form></form></form></form></form></form></form></form></form></form></form></form></form></form></form></form>	STATE OF TEAS		17. NUECES COUNTY DOES NOT REDUIRE BUILDING PERMITS.
<form><form><form><form><form><form><form><form><form><form><form></form></form></form></form></form></form></form></form></form></form></form>	COUNTY OF NUELES 8 VE. OWNEDS YOUT CANTUL LO, HENEDY ORDERY THAT VELANE THE OWNEDS OF THE LAND REVENUE WITH THE DOWNEDBUT OF REPORTING PLAT, SURVEY, TO A LEW IN PAGE OF		15. THE PLACEMENT OF UTLITY LINES WITHIN THE ROAD RIGHT OF WAY SHALL CONTORN WITH THE NUECES COUNTY ACCOMMODITIONS OF UTLITY LINE ROADITES WITHIN COUNTY RIGHT OF WAY, C FULLOW CHAPTER 1
	Show, That of degree and a that have that and lead simples we set set the set of the set of the set of the set metricular solution, we believe design to the function of provided and that the relations of the the demonstration of the set of the set of the set of the the relations were both the demonstration of the set of the set of the set of the set of the set of the set of the	THM 1' OR WITH DEMARTE AREAS LESS THAN ONE SQUARE MILE AND AREAS PROTEITED BY LENEDS FROM IS ANALL CHARGE FLOOD AND AN AREA (FE 2004 AC) OPEN LESS THAN DATE. A LEDAL DEPENDENTION AND INJURY AND TAKEN OF LAND, MORE ON LESS A PORTION OF THE SOUTH HAVE	and non-interest (a)).
	GEDROE SHHHEEN, MANAGING PARTNER		REBUTING IN CONTRAINED OF THE ENVIRONMENT, PLANNING WATERIALS SHALL INCOME, NOW TAKE PLOTATION IS ELVIRATED.
	STATE OF THESE &	 THE VARID RECONFIDENT, AS DEPICTED, IS A REQUIREMENT OF THE UNITED DEVELOPMENT CODE AND IS SUBJECT TO CHANKE AS THE ZONING MAY CHANGE. 	(B) GATE VALVE TO BE INSTALLED AFTER THE PUMP.
	COUNTY OF NUELES 8		
		 THE PROPERTY OWNER SHALL OF RESPONSIBLE FOR EXCLUSION THAT ANY PROPOSED CONSTRUCTIONS OR ALTERATIONS OCCURRING ON SAID PROPERTY WILL COMPLY WITH 14 CFR, §77 (TITLE 14, PART 77), FEIEPAL 	 Her Bullinten contribution adirector with NUERS COUNT ALL NERVESETS SHALL RE NERVENTE FOR ONE HER FIRM FOR ONE OF ACCEPTANCE OF THOSE WINNER/DITS IN THE NERVES COUNT CONSISTENCES COUNT.
	INTERVIEW PUBLIC: 10 AND PORTARY STATE OF TEXAS		
		12. NO FENCES WILL HE ALLONED WITHIN DRAINAGE EASEMENT.	STATE OF TEXAS &
		14. LUTS SHALL HE NO FURTHER SUBOMDED.	DOUNTY OF NUEDES \$
		is, which find-field floor elowitons shall be 12 inches which assume the street contraling. That the Lot Freds.	АРНОВЕР ИТ ИЕ СОЛИЗ СИНИТ-НОВЕВ СОЛИТ ИВЦИ ВРИЛИВИТ ПНУТИЕ. ВИ СОЛИТИИ СТИТИКИ И КОЛИТИИ И ВРИЛИВИТ ПНУТИКИ ВРИЛИВИТ. ВИЛИЕ УПЕКТИ С ДИТИКИ С ДИТИКИ В ИТИКИ С КИНИЗТИКИ ВИЛИКИ ВИЛИ ВИЛИКИ ТИКИТ И КОТИЧАТИК.
			PUILD NOLTH CHIPEDI
	OWNER, HEIGHT OFANTY THE WEITHER OF THE THE WEITHER HEIGHT OF A LIDE OF THE LAND EMERATED WITHIN THE MERINDER OF THE FOREDURE WAS THET BE ADDRESS THE SUBDITION AND TELEVISION FOR THE FUNCTION OF OUR DEVELOPMENT THE THEORY OF DEVELOPMENT.		
		8 <i>4</i>	
<pre>Sint Fixed is Control Fixed is The fixed is control Fixed is the fixed is the fixed is the fixed is the fixed is control Fixed is the fixed is</pre>	mie:		
<pre>http://www.com/colled_uptied_et_et_et_et_et_et_et_et_et_et_et_et_et_</pre>		290/AL 51 191 SHG	
<pre>http://www.initiation.com/initi</pre>	THS THE DAY OF, 20	SITE	DOUNTY OF NUELES 8
	NOTABLY FUELCE, IN AND FOR THE STATE OF TEXAS	N N	
<pre>bit of Texts is control with the restoration of the text of text of the text of text of the text of text of text of the text of text</pre>		8	
<pre>subs r victor if</pre>	ITATE OF TEXAS		JEDEN BUUHI 4, REVOKO, II, 44 (HERVEN) (BERETAR)
	COUNTY OF NUTCES &		
MINIMUM FINISHED FLOOP MINIMUM FINISHED FLO	L MORE N. THEOR INCIDENCE PROFESSIONEL DATA STREAM OF THEORY AND A MECH CONTRACTOR. HEIGHT CONTINUES IN THE PROFESSION INTO A MECH AND THAT ALL MAKE HERD EXAMPLE AROUND UNDER IN THEORY INTO A MECHANIC OF SUBJECTION CONSTRUCTION REPORTED.	DR 18	
Example and the set of the cost of th	VITHOUT OELAY. THIS THE DAY OF 20		
MINIMUM FINISHED FLODP LEVATION: ELEVATION: PAPPROVED PLAT prime for an end of the function of the functio	NEXEN IN WEISH, W. P. L. S.	1"=1500'	
MINIMUM FINISHED FLODE MINIMUM FINISHED FLODE ELEVATION: BE-SOURCE & RADIAL FLODE PLANNING COMMISSION MEDICAL FOR COMMISS			COMPOSITE OF AUTHORIDATION, WAS FILED FOR RECORD IN MY OFFICE THE DAY OF
HINING FINISHED FLOOP ELEVATIONS PLAT OF PLAT OF VIEW Review of the court of the provide in courts and provide in the court of the provide in the court of the provide interview of the court of the provide interview of the pr			
MINIMUM FINISHED FLOOR PLAT OF NEEDE COUNT. Itaks, the Der Allo Gen Unt written. ELEVATIONS APPROVED PLAT 11/10/2021 CAROLINE'S HEIGHTS UNIT 1 Implementation of the last o			
Responses to the first the	MINIMUM FINISHED FLOOR		
NUECES COUNTY, TEXAS		CAROLINE'S HEIGHTS UNIT 1	
BASS & WEISH ENGINEERING BOOM	AN THE DR JUP RELIES THAT A CHEEKET TOTALE 11/10/2021 PRETECHAR LOT, VIDENCE 15 HEART PRETECHAR LOT, VIDENCE 15 HEART PRETECHAR LOT, VIDENCE 15 HEART		COUNTY COUNT
		BASS & WELSH ENGINEERING THE ADDRESS & WELSH ENGINEERING STATE TX SURVEY REC. NO 100027-00. TX ENGINEERING STATE SAME REG. ND F-50-2004 S. JANDA STREET. ELT STATE SAME	

Plat



The red oval shows where the water line will be capped

Water Master Plan



Ν

Proposed Caroline's Heights Unit 1 is consistent the Water Master Plan and is near other subdivisions recently developed.