

1

Zoning Case #0414-02 Peterson Properties, Ltd.

From: "RS-6" Single-Family 6 District **To:** "CG-2" General Commercial District

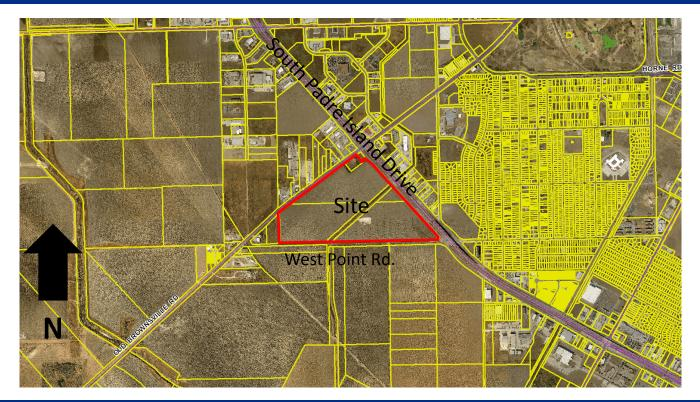


Planning Commission Presentation April 9, 2014



Aerial Overview









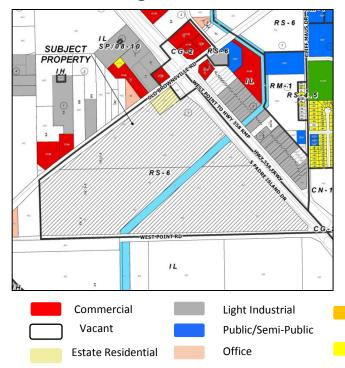








Existing Land Use



Future Land Use



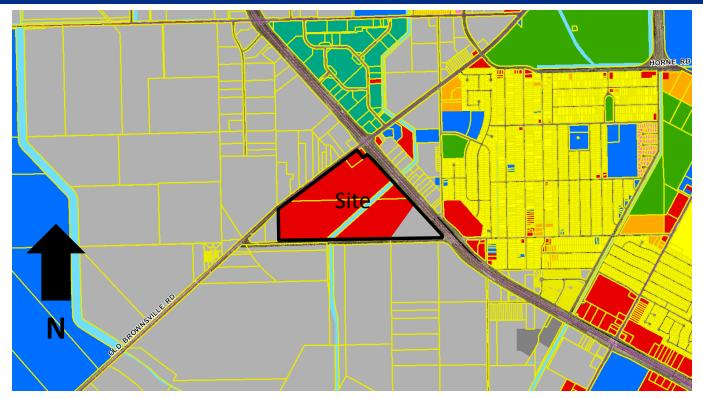


Research/Business Park



Future Land Use Map







Pictures



Intersection of Old Brownsville Rd. and SPID



West along SPID





Pictures



East along Old Brownsville Rd.



West along West Point Rd.





Pictures



Subject Property

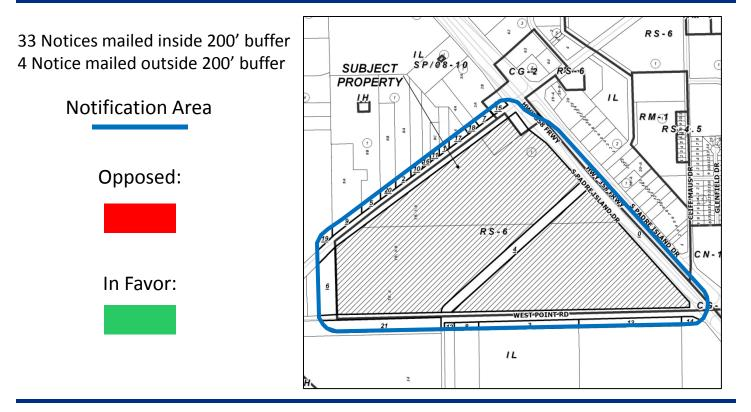






Public Notification







Staff Recommendation



Approval of the

"CG-2" General Commercial District