STATE OF TEXAS §

COUNTY OF NUECES §

WE, CATAMARAN PROPERTIES, LTD., A TEXAS LIMITED PARTNERSHIP, HEREBY CERTIFY THAT WE ARE THE OWNERS OF THE LAND EMBRACED WITHIN THE BOUNDARIES OF THE FOREGOING PLAT, SUBJECT TO A LIEN IN FAVOR OF CHARTER BANK, THAT WE HAVE HAD SAID LAND SURVEYED AND SUBDIVIDED AS SHOWN, THAT STREETS AND EASEMENTS AS SHOWN HAVE BEEN HERETOFORE DEDICATED, OR IF NOT PREVIOUSLY DEDICATED, ARE HEREBY DEDICATED TO THE PUBLIC USE FOREVER, AND THAT THIS PLAT WAS MADE FOR THE PURPOSES OF DESCRIPTION AND DEDICATION.

THIS THE _____ DAY OF _____, 20____,

TRACY	LONG,	EXECUTIVE	MEMBER	OF
CATAMA	RAN M	ANAGEMENT,	L.L.C.,	
MANAGI	NG PAP	RTNER		

STATE OF TEXAS §

COUNTY OF NUECES 8

THIS INSTRUMENT WAS ACKNOWLEDGED BEFORE ME BY TRACY LONG, EXECUTIVE MEMBER AND MANAGING PARTNER OF CATAMARAN PROPERTIES.

THIS THE _____ DAY OF _____, 20____,

NOTARY PUBLIC, IN AND FOR THE STATE OF TEXAS

STATE OF TEXAS § COUNTY OF NUECES § WE, CHARTER BANK., HEREBY CERTIFY THAT WE ARE THE HOLDERS OF A LIEN ON THE LAND EMBRACED WITHIN THE BOUNDARIES OF THE FOREGOING MAP AND THAT WE APPROVE THE

SUBDIVISION AND DEDICATION FOR THE PURPOSES AND CONSIDERATIONS THEREIN EXPRESSED.

BY:

TITLE:

STATE OF TEXAS § COUNTY OF NUECES §

THIS INSTRUMENT WAS ACKNOWLEDGED BEFORE ME BY _____ (NAME), _____ (TITLE) OF CHARTER BANK.

THIS THE _____ DAY OF _____, 20 ____.

NOTARY PUBLIC IN AND FOR THE STATE OF TEXAS

NOTES:

1. THE YARD REQUIREMENT, AS DEPICTED, IS A REQUIREMENT OF THE UNIFIED DEVELOPMENT CODE AND IS SUBJECT TO CHANGE AS THE ZONING MAY CHANGE.

2. THE BASIS OF BEARINGS IS THE COMMON NORTH BOUNDARY LINE OF THE SUBJECT TRACT AND SOUTH BOUNDARY LINE OF OVERLAND MEADOWS UNIT 4, EAST, A MAP OF WHICH IS RECORDED IN V. 64, P. 123 - 125, M. R. AS SHOWN.

3. SET 5/8" I.R.'S AT ALL CORNERS UNLESS SHOWN OTHERWISE.

4. THE SUBJECT SITE IS IN ZONE "C" (AREA OF MINIMAL FLOODING) PURSUANT TO FIRM (FLOOD INSURANCE RATE MAP), COMMUNITY PANEL NO. 485464 0130C, CITY OF CORPUS CHRISTI, TEXAS, EFFECTIVE DATE JULY 18, 1985.

5. THE RECEIVING WATER FOR THE STORM WATER RUNOFF FROM THIS PROPERTY IS THE CORPUS CHRISTI INNER HARBOR DRAINAGE BASIN. THE TCEQ HAS CLASSIFIED THE AQUATIC LIFE USE FOR THE CORPUS CHRISTI INNER HARBOR AS "INTERMEDIATE".

6. DRIVEWAY ACCESS TO ROBBY DRIVE AND MCKINZIE ROAD SHALL NOT BE PERMITTED.

7. THE AREA OF THIS PLAT INCLUDING STREET DEDICATIONS IS 12.479 ACRES.



OVERLAND M CORPUS CHRISTI, N

A 12.479 ACRE TRACT (237 AC. TRACT, OUT OF SURVEY AND ALSO BEING A PORT DOC. 2006023082, OFFICIAL

BASS & WELSH ENG 3054 S. ALAMEDA CORPUS CHRISTI, T

Exhibit 1

	STATE OF TEXAS §	
	COUNTY OF NUECES §	
	HEREBY CERTIFY THAT THE FOREGOING PLAT GROUND UNDER MY DIRECTION, IS TRUE AN	ONAL LAND SURVEYOR OF BASS & WELSH ENGINEERING, T WAS PREPARED FROM A SURVEY MADE ON THE ID CORRECT AND THAT WE HAVE BEEN ENGAGED TO SET SUBDIVISION CONSTRUCTION IMPROVEMENTS WITHOUT
	THIS THE DAY OF	, 20,
		NIXON M. WELSH, R.P.L.S.
	STATE OF TEXAS §	
	COUNTY OF NUECES § THE FINAL PLAT OF THE HEREIN DESCRIBED DEPARTMENT OF DEVELOPMENT SERVICES OF	O PROPERTY WAS APPROVED BY THE ENGINEER FOR THE F THE CITY OF CORPUS CHRISTI, TEXAS
		RENEE T. COUTURE, P.E. DEVELOPMENT SERVICES ENGINEER
		DATE
HEMLER BANDERA DR. PIDNEER DR. HEMLER BANDERA DR. PIDNEER DR. MCKINZIE RD RUSH LN	STATE OF TEXAS § COUNTY OF NUECES §	
GOLD RUSH UN	THE FINAL PLAT OF THE HEREIN DESCRIBE CORPUS CHRISTI, TEXAS, BY THE PLANNIN	ED PROPERTY WAS APPROVED ON BEHALF OF THE CITY OF G COMMISSION.
SITE"	THIS THE DAY OF	, 20,
YEAGER DR.	CHAIRMAN PHILLIP J. RAMIREZ, A.I.A., LEED AP	SECRETARY MARK E. VAN VLECK, P.E.
$\frac{\text{LOCATION MAP}}{1'' = 400' \text{ APPROX.}} 0 200' 400' 800'$		
SCALE: 1"= 400'		
SCALE: 1 = 400		
	STATE OF TEXAS §	
DECEIVEN	COUNTY OF NUECES §	
SEP 3 0 2013	I, DIANA T. BARRERA, CLERK OF THE COU DO HEREBY CERTIFY THAT THE FOREGOING	
DEVELOPMENT SERVICES SPECIAL SERVICES		WITH ITS CERTIFICATE OF AUTHENTICATION, WAS
Ν	FILED FOR RECORD IN MY OFFICE THE	DAY OF, 20, 20, ND DULY RECORDED THE DAY
PLAT OF		AT O'CLOCKM. IN THE MAP
RLAND MEADOWS UNIT 6	RECORDS OF SAID COUNTY IN VOLUME	
CHRISTI, NUECES COUNTY, TEXAS	WITNESS MY HAND AND SEAL OF THE COU CORPUS CHRISTI, NUECES COUNTY, TEXAS,	JNTY COURT IN AND FOR SAID COUNTY AT OFFICE IN , THE DAY AND YEAR LAST WRITTEN.
A 12.479 ACRE TRACT OF LAND OUT OF THE A.M. FRENCH AC. TRACT, OUT OF SURVEY 417, ABS. 571, NUECES COUNTY, TEXAS AND ALSO BEING A PORTION OF 29.896 ACRE TRACT 3,	BY:	
DOC. 2006023082, OFFICIAL PUBLIC RECORDS OF SAID COUNTY	DEPUTY	DIANA T. BARRERA, CLERK COUNTY COURT NUECES COUNTY, TEXAS
S & WELSH ENGINEERING 54 S. ALAMEDA STREET JS CHRISTI, TEXAS 78404 COMP. ND.: PLAT.DWG JDB ND.: 13051 SCALE: 1" = 60' PLAT SCALE: SAME SHEET 1 OF 1		

Page 1 of 2

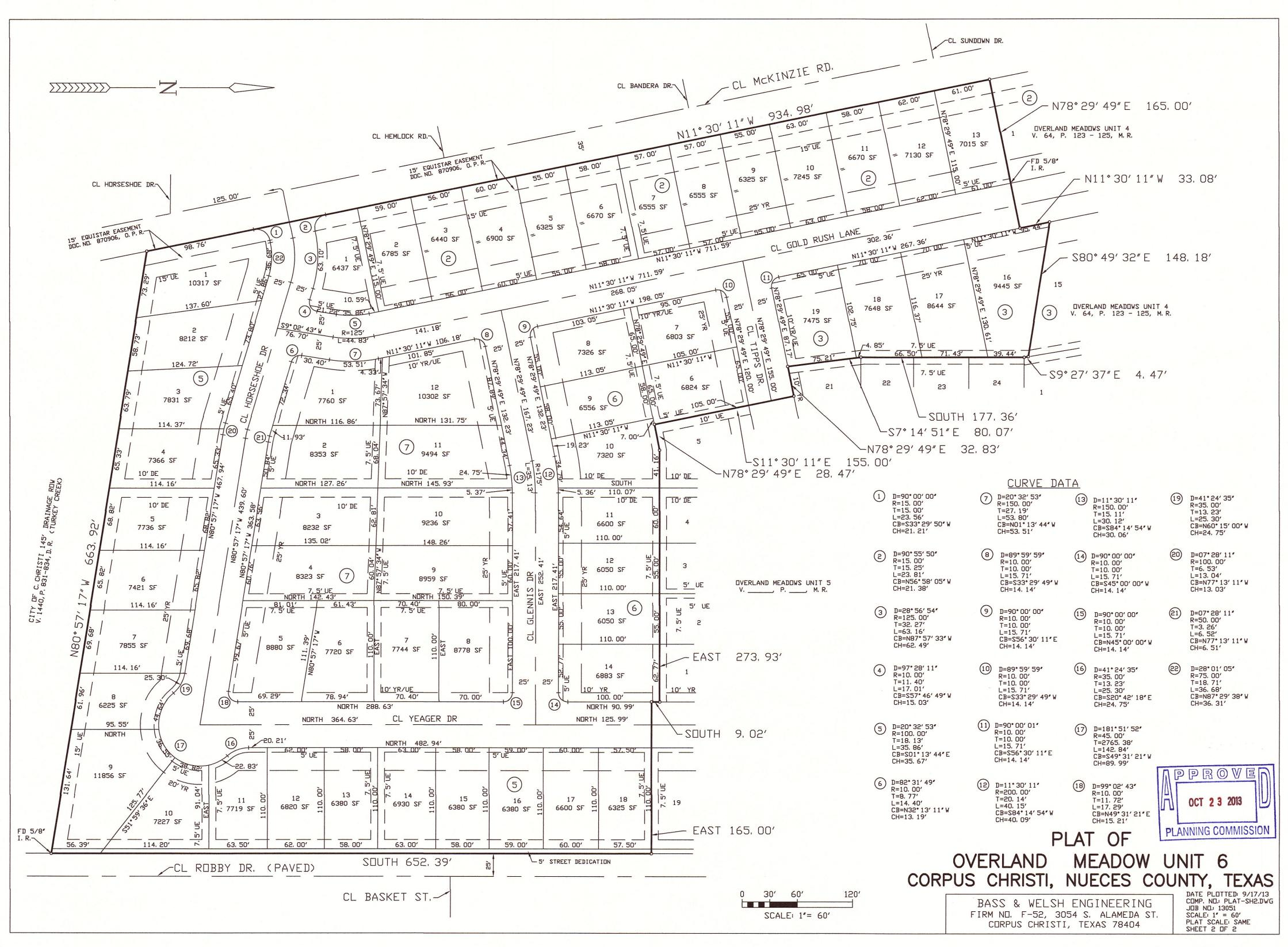


Exhibit 1

Page 2 of 2

APPLICATION FOR WATER LINE REIMBURSEMENT

We, First Landmark, Inc. P.O. Box 331308, Corpus Christi, Texas 78463, owner and developer of proposed Overland Meadows Unit 6, hereby request reimbursement of \$104,218.24 for the installation of the water Grid main in conjunction with Overland Meadows Unit 6, as provided for by City Ordinance No. 17092. \$104,218.24 is the construction cost, including 12% Engineering, Surveying, and Testing, in excess of the water lot fee, as shown by the cost supporting documents attached herewith.

Moses Mostaghasi, President

THE STATE OF TEXAS §

COUNTY OF NUECES §

This instrument was acknowledged before me on <u>kepnany 19</u>, 20<u>14</u>, by

Moses Mostaghasi, President of First Landmark, Inc., on behalf of the said corporation.



Notary Public in and for Nueces County, Texas

CERTIFICATION

The information submitted with this application for reimbursement has been reviewed and determined to be correct. Reimbursement is subject to:

(a) Sufficiency of funds in the Grid Main Trust Fund, and

(b) Appropriation and approval by the City Council.

Development Services Engineer

APPLICATION FOR WATER LINE CREDIT

We, First Landmark, Inc., P.O. Box 331308, Corpus Christi, Texas 78463, owners and developers of proposed Overland Meadows Unit 6 subdivision, hereby apply for \$10,192.00 credit towards the water lot fee for the installation of the water Grid main as provided for by City Ordinance No. 17092. \$114,410.24 is the construction cost, including 12% Engineering, Surveying, and Testing, as shown by the cost supporting documents attached herewith.


Atta	
Moses Mostaghasi, President	

§

THE STATE OF TEXAS

COUNTY OF NUECES §

This instrument was acknowledged before me on <u>UARCH</u> <u>31</u>ST _____, 2014, by Moses Mostaghasi, President of First Landmark, Inc.



Notary Public in and for the State of Texas

IMPROVEMENTS TO OVERLAND MEADOWS UNIT 6 CORPUS CHRISTI, NUECES COUNTY, TEXAS

CITY STANDARD SPECIFICATIONS big rightness, bin of correst primits practices of sector law estimates from the Link of correst reasons estimates and the sector law of the 에 가 아니는 것이 있는 것이 있다. 것이 있는 것이 있는 것이 있는 것이 있는 것이 있다. 것이 있는 것이 있는 것이 있는 것이 있는 것이 있다. 것이 있는 것이 있는 것이 있는 것이 있는 것이 있다. 것이 있는 것이 있는 것이 있는 것이 있는 것이 있는 것이 있다. 것이 있는 것이 있는 것이 있는 것이 있다. 것이 있는 것이 있는 것이 있는 것이 있다. 것이 있는 것이 있는 것이 있다. 것이 있는 것이 있는 것이 있는 것이 있다. 것이 있는 것이 있는 것이 있다. 것이 있는 것이 있는 것이 있는 것이 있는 것이 있다. 것이 있는 것이 있는 것이 있는 것이 있다. 것이 있는 것이 있는 것이 있는 것이 있다. 것이 있는 것이 있는 것이 있다. 것이 것이 있는 것이 있는 것이 있다. 것이 있는 것이 있다. 것이 것이 있는 것이 있다. 것이 있다. 것이 있다. 것이 것이 있다. 것이 있다. 것이 있다. 것이 있다. 것이 것이 있 것이 것 같이 것이 있다. 것이 것이 것 같이 것이 있다. 것이 것 것이 있다. 것이 것 같이 같이 않다. 것이 것 같이 않다. 것이 것 같이 않다. 것이 것 같이 않다. 것이 것 같이 않다. 것이 있 같이 않아. 것이 있다. 것이 있다. 것이 것 것이 있다. 것이 것 것이 있다. 것이 있다. 것이 것 같이 같이 않이 Address FL, FLL Mill Strandson, end Color and Address Education Concentry Color and Address Concentry References and Address Concentry References Thursdawn Theory Colorading & and D Lod entry Address, and Address, Thursdawn and Colorador Address, and address, and address, and address, and a address, and address, and address, and address, and a address, and address, a mas public co weight the state of rest and the state of th States and a WIND TO BE AND A REAL PROPERTY A REAL PROPERTY AND A REAL PROPERTY INC GAMPS Lookers States Southern Darmag as _____ Patterne Pathweb Chapter Concepting Relationses (2012) (Carcille Dirac(2017)) Phanel, models, reach are Cardin Phanels, models, reach are Cardin LATED DRADMATE TTO IN PALORES INCOME AND PAVING, GRADING AND DRAMAGE HOTES 1 AL PROPERTY CONTRACTOR AND DEPENDENCES, MARKED AND SALES AND WALTS AND THE SALES AND A Data Section of a -I of 2 million total ----and the second second second and shares which party much at should be then TRAFFIC CONTROL AND Condenarios Sona, Probei Pr. Barry, Barriston (P) Coloris will be designed (Contract of Aller a small Land Adda small inginality moder.chilis stations, konfi of al. Similit anythickness al. o and comp down pillar, as person a fixed offer allight confist al. a mir Excellent, 1' fill right companying, and 18 Manufalli and bas martin, fixedami, 1' fill right companying and marting the fill PART OF A DES BAT MANT 11 ADMINISTRA DALL MET ALL BACKMARKS, BAT-CALL MID BINGS REPLANDED WIN RELATED TO LINESH ADDIVENSIAN PACKAGES AND PARENTS. MATER HOTES I PROVE SHOULD BEETS 12 up sprang nu bu buil card pro bit a bit (Desirable and Peak for earl) a result call new source 12 And 1989 Andre - Mar dry we London night the Proof drawn of 6400 Amply the CO Small Definit Conferent Andre Profile of all Adv Code Profile 3 CONFIDENCE AND ADDRESS of some when s, bit best of block and all ricolul suits been did 2 al tempts that states a state of a second state of a second state of a second state of a second state of the second state of the second state of the second state of the second states of the second s all many more sively by some for all particle from addressing, and formall and data. At all and the succession of some for all and and fort. unter Channel (Collin and an factors (Coll and a source) of a fact Rank adaption (Coll 317-1, and an factors (Coll and a source) of a fact Rank adaption (Coll 317-1, and an factors (Coll and a source)) 3 will chardly simply over a "simple of "source and "source and the provide a source and the provide a source and the provided and the provide 7 ML MARY SERVICE LINES DOWNLOB IT DESIGN FOR SAMAE AND DESIGN. AND A CARD AND AND A CARD AND A ELECTRICAL CASING PIPE HOTE EXTERNAL CARGE FIRST BINLING IN THE EXCERNAL OF FIRST, SALENDER BLAD, CHIPER BOOK DRB INFORM STATUTE SERIE of LOD LATT). CARGES SHE FIRST FIRST (EXCERNAL WITH CONSTRAINT FOR BARTOR DR MORENT SEX OF CARGEST ONE AND CONSTRAINT SERIES OF THE DR SEARCHDENT OF CR., FLACE EXCERNAL CARGEST AND ADDRESS. INFORMATION OF DR SEARCHDENT OF CR., FLACE EXCERNAL CARGEST AND ADDRESS. INFORMATION OF DR SEARCHDENT OF CR., FLACE EXCERNAL CARGEST AND ADDRESS. INFORMATION OF a discount from Indext Address Constraint ADDRESS. INFORMATION OF ADDRESS. IN OF a discount from Indext Address Constraint ADDRESS. IN BARTONNE OF ADDRESS. STOPM WATER POLILITION PREVENTION

	APPLICIENTIAN	LEGEN
	adment freehadent	-
Ó	BARY HE 1	G.
	4" DOWNERS CARD AND DATES	
+ CW	· CONTE THE	0.6
96.	anneal Collector	
	Out of Probabil	0000
**		†
19" 809	N. HERADINGS CONTRACT AND	(10)
800	Ingell-of-one Lot	R.
0/0	mad-ad-ave Urit	re-
73	1" Souther Streth Link	a t
45.	within the second second	¢Ĵ
15	AN IN STRAT IN DATE:	
4%	IT with the	*
18	way appropriate	π.
	State Westman beaut on "A.	8,45
		RCP
		PT
54015		15
NELLER IN A REPORT POR SET OF PLANE AN UNEL IN THE PERMIT	o of scenary state	6 - 0.00
		197
and the diversion of the A. P. Mr. wave, dependent	Made a Prin want service	1 Jane
(altar, andig n.s. od diedas weiniger Alter geine, f. f.ic. unst, dasoda die met die Mine, f.ic. weid, dasodations od the :	and series	809
in a state of the		
al feat la' adjunct feit e' ant l' annum vierten and ad stations and stations and showing administration of reference and references and a station of the stations and references and the stations and the stations	3	*16
NUL/SERIAL ADDIA/CARDS ATTALS		
ALL/ADDA BACKTL/AND/CHT ADAM/ADA	New Mail and Contri	۵ C
BEARS - 14617 1 47 1		
10400 - 104076 I - 0		
STREET LIGHT FEES		
2 a North (Sening, one anti-scatter from humanist run articles, and heat, too in a then bell (27) of task from all here's ch containers and any from the here's ch containers and any from the here.	the units of out	
ten final II Balling sale is an filler in art mover familians to playing an it the real and		GENERAL I
at has in the stallards in the city just	er conflicter	* BAREmetri : pri apricultation nili Elizabilitation (Elizabilitation) (Elizabilitation) (Elizabilitation) all a product print all a product print all balls works 1
		affet m Mt PL
		al a make ma
		a combacter
al all 4" and 4" solid PETRON Publication	N Million of decimination	3. Distribution (1986) Learne Status of L. Ing city and pro- Politic units of angeigting area of
a we we set fullying an encief.	e say wats formed	5 Examples Tes
s or calls carls pointed and all decisions of a	nud) for figure and	
t until and development Partnersh We bet		s Beeffer tan Ben de Stellande ang./od reflect Politat fandt ge feit organ et be
in several part who had not a first setting and	and Alleria and Anna	

50	JOUN I '
	- PROPOSED FACILITIES APPURTENANCES
	ance of build to ance of build
e.	CONTRACTOR OF CONT
	contact out
C+4	T HE AR HELE AND
BCBC	may call advect covertriess (st)
	manual internet to substance white
(10)	freedb alread G.Dalles
R	NAME AND AN ADDRESS OF
fan i	THE OWNER AND A DECEMBER
-	anal inter court of blocket bitting in \$4.95
62	1077
-	averal
**	being the Cranmyral Statement in Crand)
-	Paul of Teacher (Dia of Date)
8,40	ngarungi furi,an ciabri cachili
NCP IN	NUMBER CONTRACT AND
	Sector State
15	
6 = 0.94	Constraint, ICo.
137	stantalate actions finct
1.mps	Strangels Almin memory
899	Southern States January States In Land 41
110	State and well allocated and the state of th
*15	sourt and a start start (1, bot assort startage
CAL	BEFORE YOU DIG!

BENCHWARKS

the case of the state of sectors of the sectors of the sectors and the sector of the sectors of the sectors of the sectors and sectors of the sectors of the

NA COMES OF Stars States State and Action to seat of the State of t

Con 1922 The Indiana

SHAL SHE'S ALL OFFICIANE SHERY CONTINUES. MILISING STARS 511, 10 STARS. COMPRESSION

اللغان الروان معنى 10 التركيماتية المنات المستحدة المنات عن المنتخ الا عن منات ماتياتية الموال المنات بالم المنات المنات المنتخ

al average al Albert and at the street street and and the set of t

CONTRACTOR OF OPPORTUNE AND ADDRESS OF ADDRE

egenging no migner gegenninge in het minning et ann furfern of bet schen metrichenen uflich sollt finnen im der bekand ein open en ensemertung implement metrichenen, commerzie best cante het is fangt beit sollt solltenissen Lieft finde vo an einsehendiste

2 Contractor Swall Provide complex a deal wind partnersed any hardware and all applicits in antennas, werehoused and contractors of Earths and Amand.



SHEET 4


SHEET 5

	٢
•	ŀ
5. 8. 09	
	ŀ
3	Þ



Page 1 of 5

STORM WATER POLLUTION PREVENTION PLAN AND ESTIMATE SUMMARY STREET AND SIDEWALK DETAILS, SANITARY SEWER AND WATER BASE MAPS DEVELOPER MOSES MOSTAGHASI PID BOX 331300 COMPUS CHRISTL TEXAS 78+63 (301) 774-3633





------ 2-



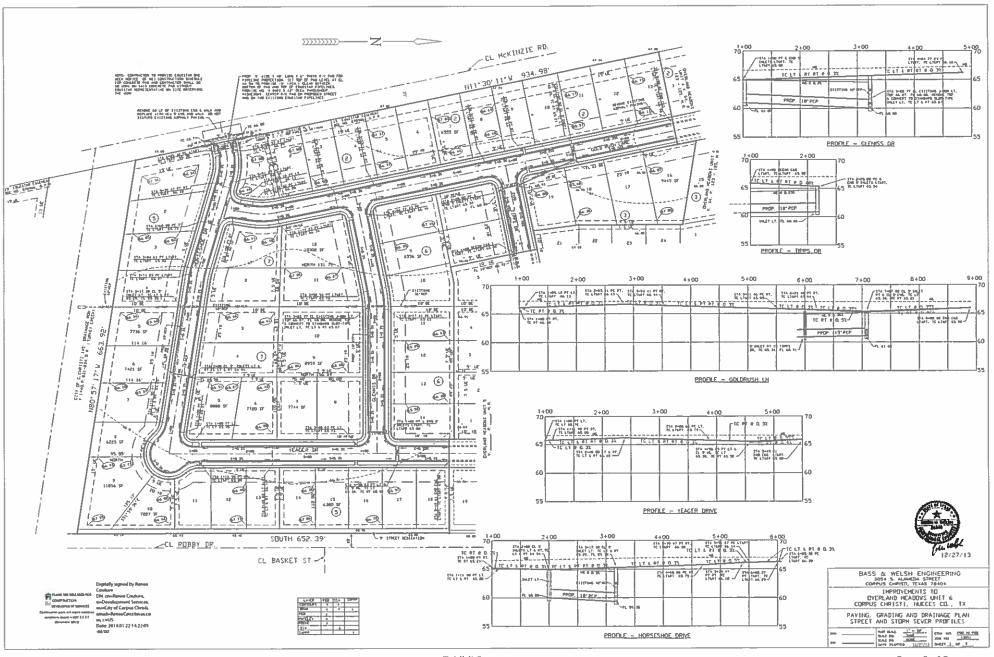
20 BHS AL

SANKTARY SEWER HOTES

and the second

Exhibit 3

I for fee al links will full the field of finite statistic bill will define, bit, Inclus, Siling, C. as had at "June only full-line field and." a construction of advantation's subject, all definition of a data sould be denote second as 5 THE OFFICE FROM LOS OF PARTY OF THE COVE ADDRESS OF SHELLING



Page 2 of 5

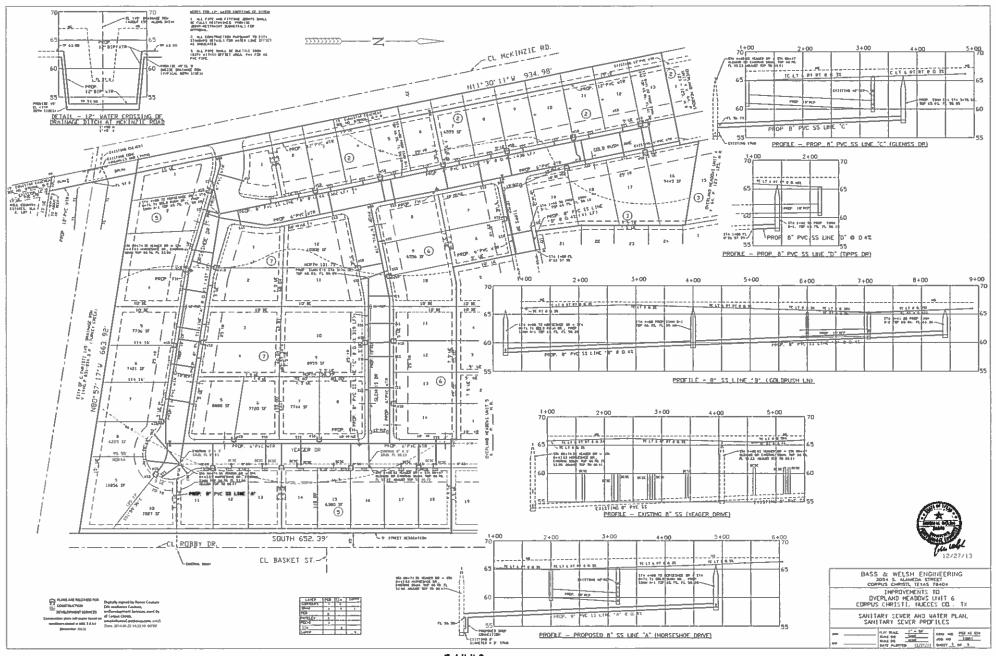
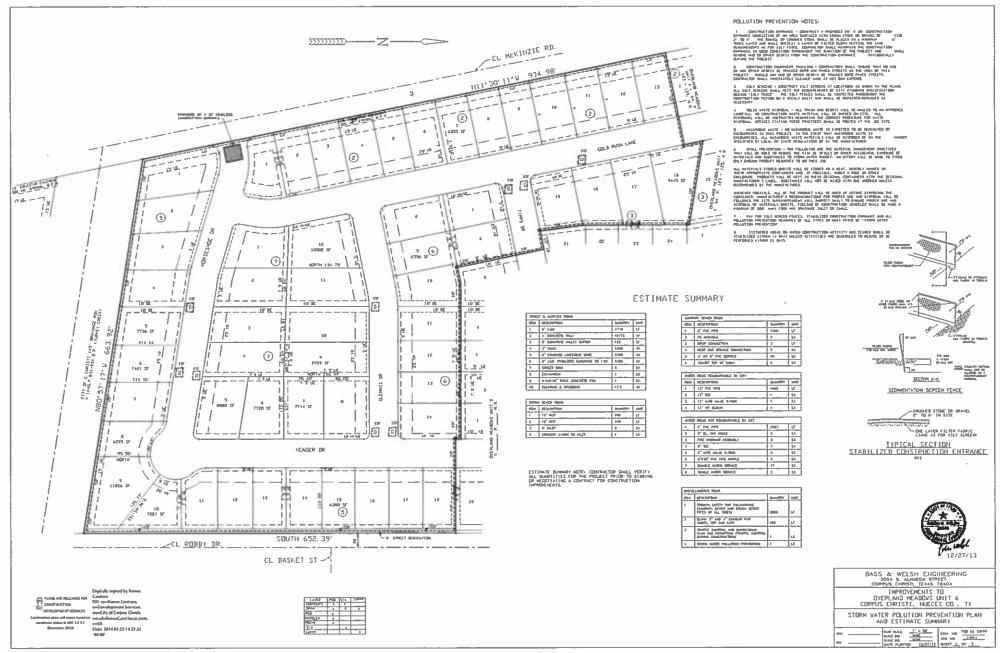


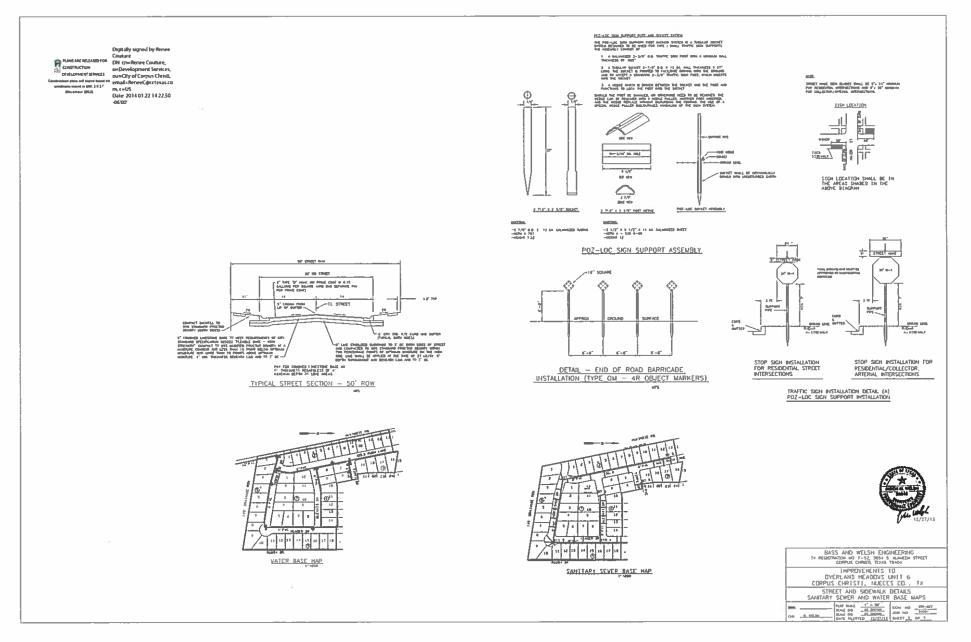
Exhibit 3

Page 3 of 5



Page 4 of 5

Exhibit 3



Page 5 of 5

BASS WELSH ENGINEERING Engineering Firm Reg. No. F-52 Surveying Firm Reg. No. 100027-00 P.O. Box 6397 Corpus Christi, TX 78466-6397 Cost Estimate Overland Meadows Unit 6

Star of 9 Saufe as Itana				
Street & Surface Items 2" HMAC	6288	SY	16.00	100,608.00
6" Curb & Gutter	4718		13.00	61,334.00
6" Limestone Base	8385		15.00	125,775.00
8" Lime Stabilized Subgrade to 2' BC	8385	SY	6.75	56,598.75
4" Thick R/C Walk	18772	SE	3.20	60,070.40
5' RC Valley gutter		LF	65.00	7,930.00
Clearing and Grubbing		LS	1,500.00	1,500.00
Excavation		LS	37,000.00	37,000.00
9'x40'x6" Concrete Pad		LS	9,000.00	9,000.00
Street Signs		EA	250.00	1,500.00
Shoet Signs	0	L. 1	230.00	461,316.15
Storm Sewer Items				,
15" RCP	189	LF	40.00	7,560.00
18" RCP	440	LF	48.00	21,120.00
5' Inlet Slot or Post Type	8	EA	2,900.00	23,200.00
Convert J Box to Inlet	1	EA	4,500.00	4,500.00
				56,380.00
Sanitary Sewer Items				
8" PVC Pipe	1560	LF	46.00	71,760.00
FG Manhole 4' Diameter	6	EA	3,500.00	21,000.00
4" or 6" PVC Service	56	EA	750.00	42,000.00
Drop Connection	3	LF	1,200.00	3,600.00
Deep Cut Connections	9	EA	2,100.00	18,900.00
Adjust top of SSMH		EA	1,650.00	3,300.00
Asphalt Patch	1	LS	1,900.00	1,900.00
				162,460.00
Water Items Reimbursable by City(Install	ed next to			
Esquistar Pipeline) 12" PVC Pipe	898	LF	74.00	66,452.00
	090	LI	74.00	00,452.00
12" Ductile Iron Pipe for ditch crossing with joint restraints	200	LF	145.00	29,000.00
12" Gate Valve w/ Box	1	EA	2,850.00	2,850.00
12" Elbow		EA	750.00	3,000.00
12" Tee, DI		LF	850.00	850.00
12 100, D1	1	LI	0.00	102,152.00
				102,122,00
Water Items Not Reimbursable by City				
6" PVC Pipe	2263	LF	35.00	79,205.00
6" Gate Valve w/ Box	9	EA	1,100.00	9,900.00
6" EL, 90*DI	9	EA	300.00	2,700.00
6" Tee, Di	7	LF	480.00	3,360.00
6" x 30" PVC Nipple	9	EA	200.00	1,800.00
Fire Hydrant Assembly	3	EA	3,800.00	11,400.00
Double Water Service	27	EA	650.00	17,550.00
Single water service	2	EA	550.00	1,100.00
				127,015.00
Miscellaneous Construction				
Blank 2' and 4' Conduit for AEP	150	LF	10.00	1,500.00
Traffic Control & Barricading Plan	1	LS	5,000.00	5,000.00
(During Construction) Trench Safety for Excavations				
(Sanitary Sewer & Storm	2889	LF	5.00	14,445.00
Sewer Pipes of all Sizes)				0.00
Storm Water Pollution Prevention	1	LS	2,500.00	2,500.00
				23,445.00

TOTAL \$ 932,768.15

OVERLAND MEADOWS UNIT 6 GRID MAIN WATER ITEMS REIMBURSEMENT ESTIMATE

ITEM	DESCRIPTION	QUANTITY	UNIT	UNIT PRICE	AMOUNT
12" WATER	GRID MAIN EXTENSION (CITY PORTION)				
1	12" PVC PIPE	898	LF	74.00	66,452.00
2	12" DUCTILE IRON PIPE FOR DITCH CROSSING W/JOINT	200	EA	145.00	29,000.00
3	12" TEE	1	EA	850.00	850.00
4	12" GATE VALVE W/BOX	1	EA	2,850.00	2,850.00
5	12" 45° ELBOW		EA	750.00	3,000.00
			\$ 102,152.00		
12% ENGINEERING, SURVEYING, AND TESTING					<u>\$12,258.24</u>
TOTAL					\$114,410.24
LESS WATER LOT FEE					<u>-\$10,192.00</u>
TOTAL AMOUNT REIMBURSEABLE					\$104,218.24



DISCLOSURE OF INTERESTS

City of Corpus Christi Ordinance 17112, as amended, requires all persons or firms seeking to do business with the City to provide the following information. Every question must be answered. If the question is not applicable, answer with "NA".

NAME:	<u> </u>	ndmark	Inc.					
STREET:	_PO Bo	x 33130	8	CITY: Cor	pus Christi		ZIP:	78463
FIRM is:	Corpor	ation [] Partnership	Sole Owner	Association	Other_		1
			1	DISCLOSURE Q	UESTIONS			
If addition	nal space is	necessa	ry, please use '	the reverse side (of this page or atta	ch separate	sheet.	
1. State	the name tituting 3%	es of ea	ch "employee	e" of the City o	of Corpus Christi e named "firm". Job Title and C	having a	n "owne	•
	None							
	tituting 3%	or more		ship in the abov	Corpus Christi e named "firm". Title	having an	"owne	ership interest"
	tituting 3%			ber" of the City ship in the above	of Corpus Chris e named "firm". Board, Commis	-		ership interest"
on an	y matter r of the own	elated to		f this contract a	nsultant" for the C and has an "owne Consultant			
	None							
	· · ·	<u></u>	<u></u>	CERTIFIC	 ATE			
withheld o	disclosure d	of any inf		ested; and that s	of the date of this s upplemental stater			
Certifying		Moses Print)	Mostaghasi		T	itle: <u>Pre</u>	<u>esident</u>	
Signature	of Certifyin	g Person	than		6	late: 3-3	31-2014	1

K:\Developmentsvcs\shared\Land development\ordinance administrationapplication forms\forms as PER LEGal\2012DisclosUre of interests Page 1 of 2 Exhibit 5

DEFINITIONS

- a. "Board Member". A member of any board, commission or committee appointed by the City Council of the City of Corpus Christi, Texas.
- b. "Employee". Any person employed by the City of Corpus Christi, Texas, either on a full or part time basis, but not as an independent contractor.
- c. "Firm". Any entity operated for economic gain, whether professional, industrial or commercial and whether established to produce or deal with a product or service, including but not limited to, entities operated in the form of sole proprietorship, as self-employed person, partnership, corporation, joint stock company, joint venture, receivership or trust and entities which, for purposes of taxation, are treated as non-profit organizations.
- d. "Official". The Mayor, members of the City Council, City Manager, Deputy City Manager, Assistant City Managers, Department and Division Heads and Municipal Court Judges of the City of Corpus Christi, Texas.
- e. "Ownership Interest". Legal or equitable interest, whether actually or constructively held, in a firm, including when such interest is held through an agent, trust, estate or holding entity. "Constructively held" refers to holding or control established through voting trusts, proxies or special terms of venture or partnership agreements.
- f. "Consultant". Any person or firm, such as engineers and architects, hired by the City of Corpus Christi for the purpose of professional consultation and recommendation.