PLANNING COMMISSION FINAL REPORT

Case No. 0316-02 **HTE No.** 16-10000003

Planning Commission Hearing Date: April 6, 2016

Applicant & Legal Description	Applicant/Owner: Alex Azali/Dorsal Development, LLC Legal Description/Location: Being a 13.814 acre tract of land out of a portion of Lots 13 and 14, Section 27, Flour Bluff and Encinal Farm and Garden Tracts, located along the north side of Wooldridge Road between Bevo Drive and Gold Star Drive.			
Zoning Request	From: "RM-1" Multifamily 1 District To: "RM-2" Multifamily 2 District Area: 13.814 acres Purpose of Request: To allow for the development of a 360-unit multifamily project.			
		Existing Zoning District	Existing Land Use	Future Land Use
pu	Site	"RM-1" Multifamily 1	Vacant	Medium Density Residential
ing al ses	North	"RS-4.5" Single-Family 4.5	Low Density Residential	Low Density Residential
Existing Zoning and Land Uses	South	"RS-6" Single-Family 6	Low Density Residential	Low Density Residential
:xistii L	East	"RS-4.5" Single-Family 4.5	Low Density Residential	Low Density Residential
ш	West	"RS-4.5" Single-Family 4.5 and "RM-3" Multi- family 3	Vacant	Low and Medium Density Residential
ADP, Map & Violations	Area Development Plan: The subject property is located within the boundaries of the Southside Area Development Plan and is planned for medium density residential uses of up to 22 units per acre. The proposed rezoning to the "RM-2" Multi-family 2 District which allows 30 units per acre is not consistent with the adopted Future Land Use Map because of the proposed increase in density. Map No.: 040032 Zoning Violations: None			
Transportation	Transp	portation and Circulation : The of street frontage along World Recondary Arterial Divi	oldridge Road, whic	

R.O.W.	Street	Urban Transportation Plan Type	Proposed Section	Existing Section	Traffic Volume
Street R.(Wooldridge Road	"A2" Secondary Arterial Divided	100' ROW 54' paved	66' ROW 35' paved	N/A
Str.					

Staff Summary:

Requested Zoning: The applicant is requesting a rezoning from the "RM-1" Multifamily 1 District to the "RM-2" Multifamily 2 District which would allow an increase in density from 22 units per acre to 30 units per acre.

Development Plan: The applicant requests a rezoning to develop a multifamily project with approximately 360 units. The proposed density is 26.51 units per acre. A site development plan was submitted for review and is attached hereto.

Existing Land Uses & Zoning: The subject property is zoned "RM-1" Multifamily 1 and is vacant. North and east of the subject property is zoned "RS-4.5" Single-Family 4.5 and consists of low density residential neighborhoods. To the south is zoned "RS-6" Single-Family 6 and also consists of a low density neighborhood. To the west of the subject property is a developing low-density residential neighborhood in the "RS-4.5" Single-Family 4.5 district and, an assisted living facility in a "RM-3" Multifamily 3 district.

AICUZ: The subject property is <u>not</u> located in one of the Navy's Air Installation Compatibility Use Zones (AICUZ).

Plat Status: The subject property is not platted.

Comprehensive Plan & Area Development Plan Consistency: The subject property is located within the boundaries of the Southside Area Development Plan (ADP). The proposed rezoning to the "RM-2" Multifamily 2 District is not consistent with the adopted Future Land Use Map's designation of the property as medium density residential nor is it consistent with the Southside ADP. Additionally, the following policy statements are applicable to this application and warrant consideration.

- Comprehensive Plan Residential Policy Statement G: Design considerations for the proposed development should consider proximity to the adjacent singlefamily residential or low-density residential by limiting building height, providing screening fences or landscaping, building setbacks and other techniques to create an appropriate transition.
- Comprehensive Plan General Policy Statement D: New development should occur in a pattern which is cost effective. The City should encourage new development where services can be provided economically and, wherever possible, promote contiguous development.

- Comprehensive Plan Residential Policy Statement H: Encouraging infill development on vacant tracts within developed areas.
- Comprehensive Plan Land Use Policy Statement F: The density of development in an area should be directly related to the design capacity of the infrastructure.
- Comprehensive Plan Residential Policy Statement A: Each neighborhood of the City shall be protected and/or improved so as to be a desirable and attractive residential environment.
- Comprehensive Plan Residential Policy Statement E: High density residential development (more than 21 units per acre should be located with direct access to arterials.
- Southside Area Development Plan Policy Statement B.1: Providing for a compatible configuration of activities with emphasis on accommodation of existing zoning patterns and the protection of low-density residential activities from incompatible activities.

Department Comments:

- The proposed rezoning to "RM-2" Multifamily 2 District is not consistent with the Comprehensive Plan Future Land Use Map which designates the property as medium density residential.
- The "RM-1" Multifamily 1 District permits a density of 22 units per acre while the "RM-2" Multifamily 2 District permits a density of 30 units per acre.
- The density proposed is 26 units per acre which is more than the "RM-1"
 Multifamily 1 District allows, but less than the "RM-2" Multifamily 2 District allows.
- The existing zoning designation of "RM-1" was approved in the late 70's or early 80's and might be evaluated differently today given development patterns in the area.
- The site plan submitted for review has been analyzed to determine the potential impact of the increase in density, especially with regards to building height and setbacks from existing single-family uses.
- It is staff's opinion that the proposed rezoning, without appropriate design considerations, may negatively impact the surrounding residential properties, therefore, an increase in density is best considered via a Special Permit.

Zone Map Amendment and Special Permit Review Criteria:

The Zone Map Amendment Review Criteria set forth in UDC Section 3.3.5 and the Special Permit Review Criteria set forth in UDC Section 3.6.3 B have been reviewed and Staff finds the rezoning to be largely in accordance with said criteria. Applicable criteria includes the following:

- The use is consistent with the Comprehensive Plan (albeit a modest increase in density)
- Taking into account the proposed Special Permit conditions, the use is compatible with surrounding uses.
- The property to be rezoned is suitable for uses permitted by the zoning district that would be applied by the proposed amendment.
- The use does not substantially adversely affect adjacent uses.
- The use does conform in all other respect to regulations and standards in the UDC.
- The development provides ample off-street parking.

Planning Commission and Staff Recommendations:

Denial of the change of zoning from the "RM-1" Multifamily 1 District to the "RM-2" Multifamily 2 District and, in lieu thereof, approval of the change of zoning to the "RM-1/SP" Multifamily 1 District with a Special Permit, subject to the following conditions:

- 1. <u>Uses</u>: All uses allowed in the "RM-1" Multifamily 1 District.
- 2. <u>Density</u>: The maximum density shall be 26.51 units per acre.
- 3. <u>Height</u>: The maximum height of any structure shall not exceed 3 stories or 45 feet, whichever is most restrictive.
- 4. *Balconies: No balcony shall face adjacent single-family development.

 [Regarding Condition #4, Staff originally proposed the following: "No balcony on the most northern buildings shall face adjacent single-family development." The Planning Commission modified the Staff Recommendation and recommended that Condition #4 not allow balconies on any building facing adjacent single-family development.]
- 5. <u>Lighting</u>: All lighting shall be shielded and meet all requirements of the UDC. Lighting may not exceed 15 feet in height in the parking area where north and east property lines are abutting single-family development.
- 6. <u>Solid Waste Containers</u>: No solid waste container shall be installed within 50 feet of the property lines adjacent to single-family development.
- 7. Other Requirements: The Special Permit conditions listed herein do not preclude compliance with other applicable UDC, and Building and Fire Code Requirements.
- 8. <u>Time Limit</u>: The Special Permit shall expire in 24 months after approval of this ordinance unless a complete building permit application has been submitted.

Vote Results

For: 6 Against: 1 Absent: 1

_
_
\sim
u
≔
_
~~
•••
•
_
ij
╼
\sim
_
_
_
_
()
_
-
\sim
~
=
_

Number of Notices Mailed - 108 within 200-foot notification area

2 outside notification area

As of April 19, 2016:

In Favor – 0 inside notification area

- 0 outside notification area

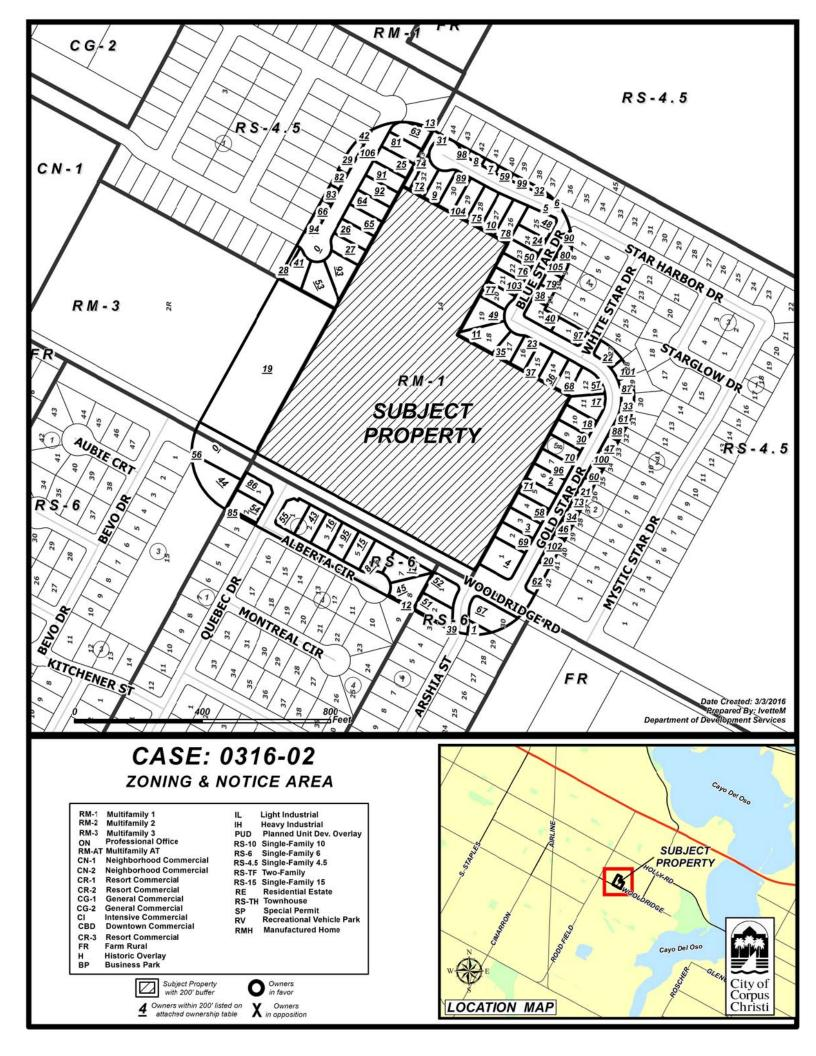
In Opposition – 3 inside notification area

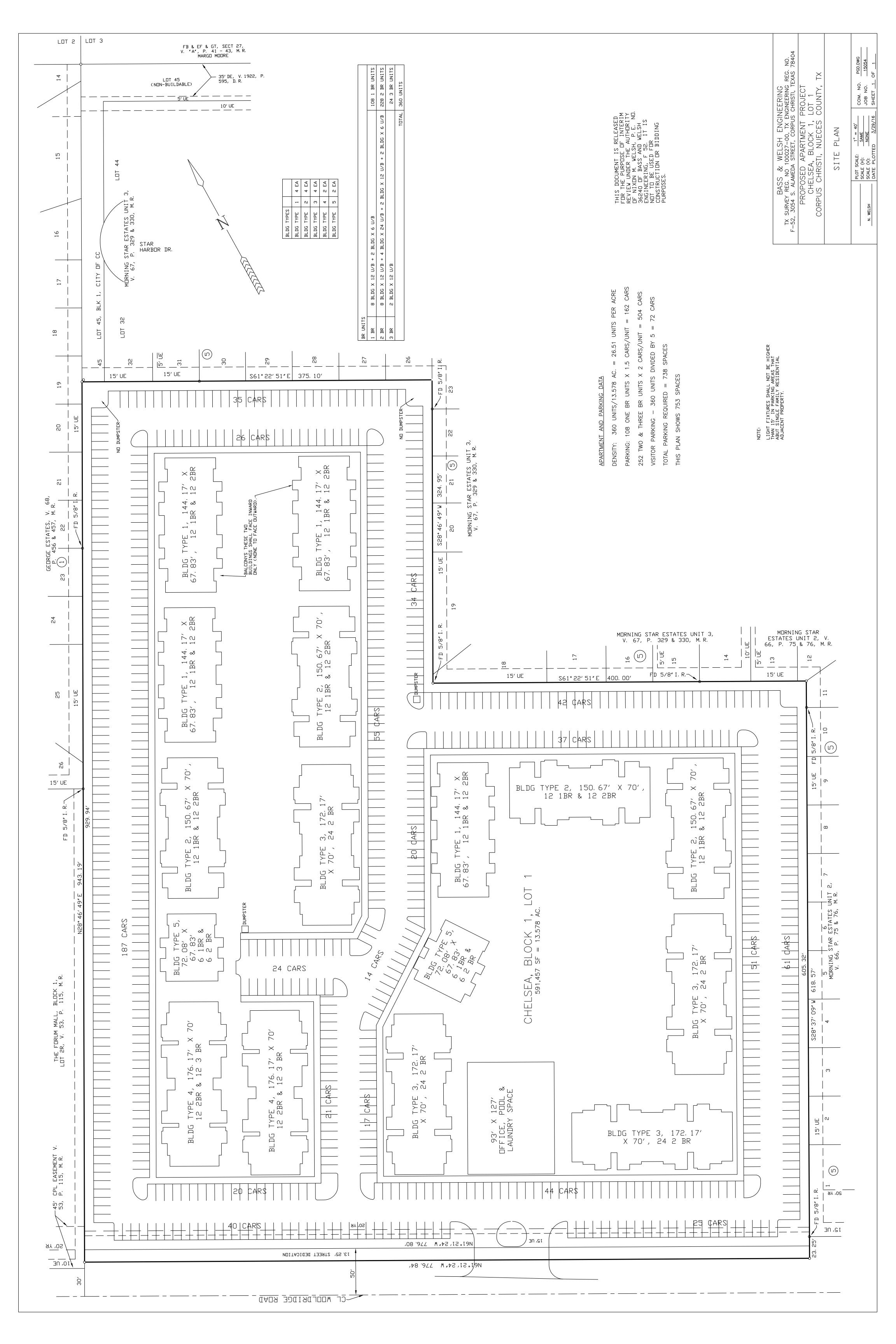
- 0 outside notification area

Totaling 1.54% of the land within the 200-foot notification area in opposition.

Attachments:

- 1. Location Map (Existing Zoning & Notice Area)
- 2. Site Plan
- 3. Application
- 4. Public Comments Received (if any)







Development Services Dept.

REZONING APPLICATION

ce Use Only

Case No.: 0316-02 Map No.: 040032

PC Hearing Date: 3/23/16 Proj.Mgr:

Hearing Location: City Hall, Council Chambers, 1201 Leopard Street

Hearing Time: 5:30 p.m.

(Corpus Christi, Texas 78469-9277 (361) 826-3240 Located at 2406 Leopard Street *A MAXIMUM OF FIVE REZONINGS CASES ARE SCHEDULED PER HEARING. *INCOMPLETE APPLICATIONS WILL NOT BE ACCEPTED.			
1.	1. Applicant: Alex Azali Contact Person : Alex Azali			
	Mailing Address: POB 8155			
	City: corpus christi State: tx ZIP: 78468 Phone: (361)688-8000)		
	E-mail:			
2.	2. Property Owner(s): Alex Azali ARP-2014 Contact Person: Alex Azali			
	Mailing Address: POB 8155			
	City: corpus christi State: tx ZIP: 78468 Phone: (361)688-8000)		
	E-mail: Cell: (361) 688-8000			
3.	3. Subject Property Address: Lt 13&14 flour bluff Tracts Area of Request (SF/acres): 13.814			
	Current Zoning & Use: RM-1 Proposed Zoning & Use: RM-2			
	12-Digit Nueces County Tax ID: 4351 -0001 -0160 2 - 7607 Ag uama	لعت		
	Current Zoning & Use: RM-1 Proposed Zoning & Use: RM-2 12-Digit Nueces County Tax ID: 4351 0001 0160 7 - 7607 Ag warraw Subdivision Name: Chaisea Legenda & Diamante 2 Block: Lot(s):			
	Legal Description if not platted: Lt13&14 flour bluff tracts sect 27 and encinal farm &garden	tracts		
4.	4. Submittal Requirements:			
	■ Early Assistance Meeting: Date Held; with City Staff			
	☐ Land Use Statement ☐ Disclosure of Interest ☐ Copy of Warranty Deed IF APPLICABLE:			
	☐ Peak Hour Trip Form (if request is inconsistent with Future Land Use Plan) ☐ Site Plan for PUD or Sp	pecial Permit		
	☐ Metes & Bounds Description with exhibit if property includes un-platted land (sealed by RPLS) ☐ Lien Holder	Authorization		
	Appointment of Agent Form if landowner is not signing this form			
l ce	I certify that I have provided the City of Corpus Christi with a complete application for review; that I am authorized to initiate as or on behalf of the Property Owner(s); and the information provided is accurate.	e this rezoning		
Ow	Owner of Agent's Signature Applicant's Signature			
Ow	Owner or Agent's Printed Name Applicant's Printed Name			
Off	Office Use Only: Date Received: 1/29/16 Received By ADP: SS			
	Rezoning Fee:1976.50 + PUD Fee0 + Sign Fee10.00 _= Total Fee1986.50			
No	No. Signs Required @ \$10/sign Sign Posting Date:			

LAND USE STATEMENT

1. State the purpose of the request and include applicable background information as to the development plan for the property, i.e., usage of property, number and square footage(s) of existing and/or proposed building(s)/unit(s), building(s)/unit(s) height, parking plans/spaces, phasing schedule of development, number of employee(s) associated with the office, business or industrial development, hours of operation, modification or demolition plans for existing structure(s), type, area and setback of signage, etc.

Need rezoning for multifamily use

2.	Identity the existing land uses adjoining the area of request:	
	North -	
	South -	
	East -	



DISCLOSURE OF INTERESTS

City of Corpus Christi Ordinance 17112, as amended, requires all persons or firms seeking to do business with the City to provide the following information. *Every question must be answered*. If the question is not applicable, answer with "NA".

NAME: Dorsal Developement LLC	
STREET: POB 8155 CITY:	corpus christi ZIP: 78468
FIRM is: Corporation Partnership Sole O	wner Association Other
DISCLOSUR	RE QUESTIONS
f additional space is necessary, please use the reverse s	side of this page or attach separate sheet.
1. State the names of each "employee" of the C constituting 3% or more of the ownership in the a	City of Corpus Christi having an "ownership interest" above named "firm".
Name	Job Title and City Department (if known)
N/A	N/A
2. State the names of each "official" of the City constituting 3% or more of the ownership in the a	ty of Corpus Christi having an "ownership interest" above named "firm".
Name	Title
N/A	N/A
constituting 3% or more of the ownership in the a Name N/A	Board, Commission, or Committee N/A
on any matter related to the subject of this contra more of the ownership in the above named "firm" Name	Consultant
N/A	N/A
I certify that all information provided is true and correct withheld disclosure of any information requested; and the	TIFICATE as of the date of this statement, that I have not knowingly hat supplemental statements will be promptly submitted to ti, Texas as changes occur.
Certifying Person: Alex Azali (Print Name)	Title: Owner
Signature of Certifying Person:	Date:

MURRAY BASS, JR., P.E., R.P.L.S. NIXON M. WELSH, P.E., R.P.L.S. www.bass-welsh.com 3054 S. ALAMEDA, ZIP 78404 361 882-5521~ FAX 361 882-1265 e-mail: <u>murrayjr@aol.com</u>

e-mail: nixmw@aol.com

BASS & WELSH ENGINEERING Engineering Firm Reg. No. F-52 Surveying Firm Reg. No. 100027-00 P.O. Box 6397 Corpus Christi, TX 78466-6397

RM-2 Zoning Tract

December 14, 2015

STATE OF TEXAS

§

COUNTY OF NUECES

δ

Description of an 13.814 acre tract of land, more or less, a portion of Lots 13 and 14, Section 27, Flour Bluff and Encinal Farm and Garden Tracts, a map of which is recorded in Volume "A", Pages 41 – 43, Map Records, Nueces County, Texas, said 13.814 acre tract as further described by metes and bounds as follows:

BEGINNING at the westernmost corner of Morningstar Estates Unit 3, a map of which is recorded in Volume 67, Pages 329 and 330, said map records, said beginning point for the northernmost corner of the tract herein described;

THENCE along the a west central boundary line of said Morningstar Estates Unit 3 S61°22'51"E 375.10' to a point for the northernmost east corner of the tract herein described and southernmost corner of Lot 26, Block 5, said Morningstar Estates Unit 3;

THENCE along a southwest boundary line of said Morningstar Estates Unit 3 S28°46'49"W 324.95' to a point for central interior corner of the tract herein described and westernmost corner of Lot 18, said Block 5, Morningstar Estates Unit 3;

THENCE along a southwest boundary line of said Morningstar Estates Unit 3 and along a west central boundary line of Morningstar Estates Unit 2, a map of which is recorded in Volume 66, Pages 75 and 76, said map records, S61°22'51"E 400.00' to a point for the northwest corner of Lot 11, Block 5, said Morningstar Estates Unit 2 and easternmost corner of the tract herein described;

THENCE along a southwest boundary line of said Morningstar Estates Unit 2 S28°37'09"W 618.57' to a point for the southernmost corner of the tract herein described and northeasterly right-of-way corner of Wooldridge Road;

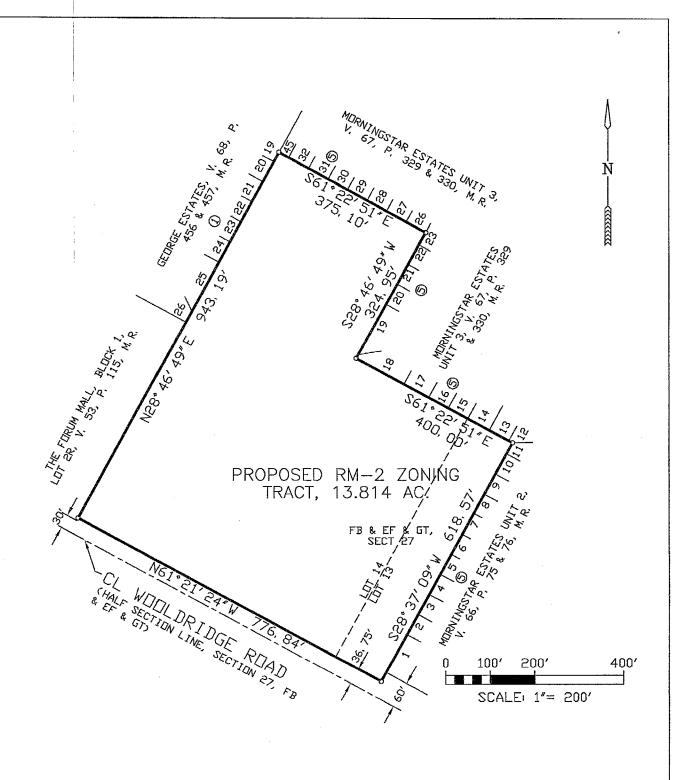
THENCE along the northeast right-of-way line of said Wooldridge Road, being along a line 36.75' northeast of and parallel to the centerline of said Wooldridge Road, N61°21'24"W 776.84' to a point for the westernmost corner of the tract herein described in the southeast boundary line of The Forum Mall, Block 1, Lot 2R, a map of which is recorded in Volume 53, Page 115, said map records;

THENCE N28°46'49"E 943.19' along said southeast boundary line of The Forum Mall, Block 1, Lot 2R and along the southeast boundary line of George Estates, a map of which is recorded in Volume 68, Pages 456 and 457, said map records, to the POINT OF BEGINNING, a sketch showing said 13.814 acre tract being attached hereto as Exhibit "B".

Nixon M. Welsh, R.P.L.S.

EXHIBIT "A"

Page 1 of 1



SKETCH TO ACCOMPANY METES AND
BOUNDS DESCRIPTION
1"=200"

BASS AND WELSH ENGINEERING CORPUS CHRISTI, TX SURVEY REG. NO. 100027-00, TX ENGINEERING REG. NO. F-52, FILE: EXB-ZONING, JOB NO. 15054, SCALE: 1" = 200' PLOT SCALE: SAME, PLOT DATE: 12/14/15, SHEET 1 0F 1

Persons with disabilities planning to attend this meeting, who may require special services, are requested to contact the Development Services Department at least 48 hours in advance at (361) 826-3240. Personas con incapacidades, que tienen la intención de asistir a esta junta y que requieren servicios especiales, se les suplica que den aviso 48 horas antes de la junta llamando al departamento de servicios de desarrollo, al número (361) 826-3240.

If you wish to address the Commission during the meeting and your English is limited, please call the Development Services Department at (361) 826-3240 at least 48 hours in advance to request an interpreter be present during the meeting. Si usted desea dirigirse a la commission durante la junta y su inglés es limitado, favor de llamar al departamento de servicios de desarrollo al número (361) 826-3240 at menos 48 horas antes de la junta para solicitar un intérprete ser presente durante la junta.

CITY PLANNING COMMISSION PUBLIC HEARING NOTICE Rezoning Case No. 0316-02

MAR 17 2016

DEVELOPMENT SERVICES
SPECIAL SERVICES

Alex Azali has petitioned the City of Corpus Christi to consider a change of zoning from the "RM-1" Multifamily 1 District to the "RM-2" Multifamily 2 District, resulting in a change to the Future Land Use Map from medium to high density residential uses. The property to be rezoned is described as:

Being a 13.814 acre tract of land out of a portion of Lots 13 and 14, Section 27, Flour Bluff and Encinal Farm and Garden Tracts, located along the north side of Wooldridge Road between Bevo Drive and Gold Star Drive.

The Planning Commission may recommend to City Council approval or denial, or approval of an intermediate zoning classification and/or Special Permit. Approval of a change of zoning, if inconsistent with the City's Comprehensive Plan, will also have the effect of amending the Comprehensive Plan to reflect the approved zoning.

The Planning Commission will conduct a public hearing for this rezoning request to discuss and formulate a recommendation to the City Council. The public hearing will be held on <u>Wednesday March 23, 2016</u>, during one of the Planning Commission's regular meetings, which begins at <u>5:30 p.m.</u> in the City Council Chambers, 1201 Leopard Street. You are invited to attend this public hearing to express your views on this rezoning request. For more information, please call (361) 826-3240.

TO BE ON RECORD, THIS FORM MUST BE FILLED OUT, SIGNED BY THE CURRENT PROPERTY OWNER(S) AND MAILED IN ITS ENTIRETY TO THE DEVELOPMENT SERVICES DEPARTMENT, P. O. BOX 9277, CORPUS CHRISTI, TEXAS 78469-9277. ANY INFORMATION PROVIDED BELOW BECOMES PUBLIC RECORD.

NOTE: In accordance with the Planning Commission By-Laws, no discussion shall be held by a member or members of this Commission with an applicant or appellant concerning an application or appeal, either at home or office, or in_person, by telephone call or by letter.

Printed Name: MARGAIRET FOX	
Address: 7466 STAIR HARBOR DR	City/State: COR DUS ChiRis hi, TX
() IN FAVOR (X) IN OPPOSITION	Phone: 361-290-1544
REASON: I paid a lot of money you	my home + 2 pay,
MISH TAXES. I did this to get complex B. I don't would think think that think that the think that the think that the think the think that the think the thin	HE STREET WOULD SUPPORT HIS h
TRATHIC THAT THIS COMPLEX WOULD	CIRCUATE.
Signature	

SEE MAP ON REVERSE SIDE Property Owner ID: 8 HTE# 16-10000003

Case No. 0316-02 Project Manager: Dolores Wood Persons with disabilities planning to attend this meeting, who may require special services, are requested to contact the Development Services Department at least 48 hours in advance at (361) 826-3240. Personas con incapacidades. que tienen la intención de asistir a esta junta y que requieren servicios especiales, se les suplica que den aviso 48 horas antes de la junta llamando al departamento de servicios de desarrollo, al número (361) 826-3240.

If you wish to address the Commission during the meeting and your English is limited, please call the Development Services Department at (361) 826-3240 at least 48 hours in advance to request an interpreter be present during the meeting. Si usted desea dirigirse a la commission durante la junta y su inglés es limitado, favor de llamar al departamento de servicios de desarrollo al número (361) 826-3240 al menos 48 horas antes de la junta para solicitar un intérprete ser presente durante la junta.

> CITY PLANNING COMMISSION **PUBLIC HEARING NOTICE** Rezoning Case No. 0316-02

MAR 17 2016 **DEVELOPMENT SERVICES** SPECIAL SERVICES

Project Manager: Dolores Wood

Alex Azali has petitioned the City of Corpus Christi to consider a change of zoning from the "RM-1" Multifamily 1 District to the "RM-2" Multifamily 2 District, resulting in a change to the Future Land Use Map from medium to high density residential uses. The property to be rezoned is described as:

Being a 13.814 acre tract of land out of a portion of Lots 13 and 14, Section 27, Flour Bluff and Encinal Farm and Garden Tracts, located along the north side of Wooldridge Road between Bevo Drive and Gold Star Drive.

The Planning Commission may recommend to City Council approval or denial, or approval of an intermediate zoning classification and/or Special Permit. Approval of a change of zoning, if inconsistent with the City's Comprehensive Plan, will also have the effect of amending the Comprehensive Plan to reflect the approved zoning.

The Planning Commission will conduct a public hearing for this rezoning request to discuss and formulate a recommendation to the City Council. The public hearing will be held on Wednesday, March 23, 2016, during one of the Planning Commission's regular meetings, which begins at 5:30 p.m., in the City Council Chambers, 1201 Leopard Street. You are invited to attend this public hearing to express your views on this rezoning request. For more information, please call (361) 826-3240.

TO BE ON RECORD, THIS FORM MUST BE FILLED OUT, SIGNED BY THE CURRENT PROPERTY OWNER(S) AND MAILED IN ITS ENTIRETY TO THE DEVELOPMENT SERVICES DEPARTMENT, P. O. BOX 9277, CORPUS CHRISTI, TEXAS 78469-9277. ANY INFORMATION PROVIDED BELOW BECOMES PUBLIC RECORD.

NOTE: In accordance with the Planning Commission By-Laws, no discussion shall be held by a member or members of this Commission with an applicant or appellant concerning an application or appeal, either at home or office, or in person, by telephone call or by letter.

Printed Name: Patricia Onn & Kristopher	Lee Cisneras
Address: 7501 Gold Star Drive	City/State: CORPUS Christ TX HATINA CEIT Phone: 361-549-2567
() IN FAVOR (WIN OPPOSITION F	Phone: 361-549-2567
REASON: The Property Value in our home. Very high road not safe for kids. Apartment con Childnen walks neighbour hood. Vand lie This a very quiet neighbour hood. Vand lie hood. Signature 03-13-1	h & traffic for small implex will have lots of zing hispray painting etc.
Property Owner ID: 36 Thank yu	Case No. 0316-02
HTE# 16-10000003	Project Manager: Dolores Wood

HTE# 16-10000003

Persons with disabilities planning to attend this meeting, who may require special services, are requested to contact the Development Services Department at least 48 hours in advance at (361) 826-3240. Personas con incapacidades, que tienen la intención de asistir a esta junta y que requieren servicios especiales, se les suplica que den aviso 48 horas antes de la junta llamando al departamento de servicios de desarrollo, al número (361) 826-3240.

If you wish to address the Commission during the meeting and your English is limited, please call the Development Services Department at (361) 826-3240 at least 48 hours in advance to request an interpreter be present during the meeting. Si usted desea dirigirse a la commission durante la junta y su inglés es limitado, favor de llamar al departamento de servicios de desarrollo al número (361) 826-3240 al menos 48 horas antes de la junta para solicitar un intérprete ser presente durante la junta.

MAR 2 1 2016

DEVELOPMENT SERVICES

SPECIAL SERVICES

Property Owner ID: 9

HTE# 16-10000003

CITY PLANNING COMMISSION PUBLIC HEARING NOTICE Rezoning Case No. 0316-02

Alex Azali has petitioned the City of Corpus Christi to consider a change of zoning from the "RM-1" Multifamily 1 District to the "RM-2" Multifamily 2 District, resulting in a change to the Future Land Use Map from medium to high density residential uses. The property to be rezoned is described as:

Being a 13.814 acre tract of land out of a portion of Lots 13 and 14, Section 27, Flour Bluff and Encinal Farm and Garden Tracts, located along the north side of Wooldridge Road between Bevo Drive and Gold Star Drive.

The Planning Commission may recommend to City Council approval or denial, or approval of an intermediate zoning classification and/or Special Permit. Approval of a change of zoning, if inconsistent with the City's Comprehensive Plan, will also have the effect of amending the Comprehensive Plan to reflect the approved zoning.

The Planning Commission will conduct a public hearing for this rezoning request to discuss and formulate a recommendation to the City Council. The public hearing will be held on <u>Wednesday</u>, <u>March 23</u>, <u>2016</u>, during one of the Planning Commission's regular meetings, which begins at <u>5:30 p.m.</u> in the City Council Chambers, 1201 Leopard Street. You are invited to attend this public hearing to express your views on this rezoning request. For more information, please call (361) 826-3240.

TO BE ON RECORD, THIS FORM MUST BE FILLED OUT, SIGNED BY THE CURRENT PROPERTY OWNER(S) AND MAILED IN ITS ENTIRETY TO THE DEVELOPMENT SERVICES DEPARTMENT, P. O. BOX 9277, CORPUS CHRISTI, TEXAS 78469-9277. ANY INFORMATION PROVIDED BELOW BECOMES PUBLIC RECORD.

NOTE: In accordance with the Planning Commission By-Laws, no discussion shall be held by a member or members of this Commission with an applicant or appellant concerning an application or appeal, either at home or office, or in_person, by telephone call or by letter.

Printed Name: Amounda Stephens
Address: 7401 Star Harbor Dr city/State: CC TX
() IN FAVOR (X) IN OPPOSITION Phone: 341-960-5397
REASON: this neighbor hood does not have the necessary infrastructure in place to support a high density development. Streets, wastewater improvements first. Amountable
necessary infrastructure in place to support a
high density development. Streets, wastewater
improvements first. Amount offens
Sighature Sighature

Case No. 0316-02

Project Manager: Dolores Wood

While I cannot speak for all of my neighbors, those conversations I have had with them lead me to several conclusions regarding the rezoning request: though not opposed to a high density multi-family development in this area in the future, my neighbors and I would prefer to see the infrastructure built to support such a development prior to any rezoning for several reasons.

First, per the Unified Development Code, RM-2 zoning permits 30 residents per acre. Given that the subject property is 13.814 acres, this would deposit at least 400 new residents in to the middle of a small residential neighborhood. While the slight widening of Wooldridge Road and addition of a turning lane from Rodd Field to Quebec has helped with traffic, the opening of Adkins Middle School has brought more traffic in to an area with few ways out. With the Oso Wetlands Preserve opening and more homes being built every day, traffic is a growing problem in this area.

Second, while Wooldridge Road between Rodd Field Rd. and Cimarron is a four-lane classified as an arterial (as of the 1987 Southside Development plan), Wooldridge Road between Rodd Field and Ennis Joslin is a two-lane farm road with wastewater ditches on either side. Those ditches, thanks to the recent rains, are overflowing stagnant water over the sidewalks that were only recently added thanks to concerned parents of Adkins Middle School students.

Third, Holly Road between Paul Jones and Rodd Field is in dire need of repairs, especially with the increased traffic to and from Adkins Middle School and the new development there. As one of the only other ways out of this neighborhood, hemmed in as we are by the Cayo del Oso and dead-end developments, it is growing rapidly overused. While the completion of Ennis Joslin between Holly Road and South Padre Island Drive was approved in the last bond election, it is not yet started and is even further from being complete. Holly, like Wooldridge, remains a two-lane farm road with wastewater ditches on either side.

Fourth, most if not all of the homes surrounding the subject property are single-story family homes. A high density apartment development two to three stories high would be out of place in the area. While we don't have the particulars of any proposed development on the site, this would be a concern for the neighbors of the subject property. Assurances that the development plan includes cottage-style single story homes (or similar) would assuage the concerns of the neighbors on this point.

Lastly, in times of severe weather, the subject property collects, filters, and absorbs much of the rain water; twice last year the run-off from it was so great that Gold Star Drive was flooded through the yards of homeowners. Replacing this natural collector/processor with a vast sea of concrete for "high density" parking, though we're sure it would be properly graded and designed, makes the neighbors worry about a higher possibility of water damage.

I would happily reconsider my opinion on this rezoning request & subsequent development if presented with an action plan that addresses the points addressed in this letter.

Thank you,

Amotohens

