

# South Alameda Street Ayers Street to Louisiana Avenue BOND 2012, Proposition 1



Council Presentation March 21, 2017



# **Project Location**

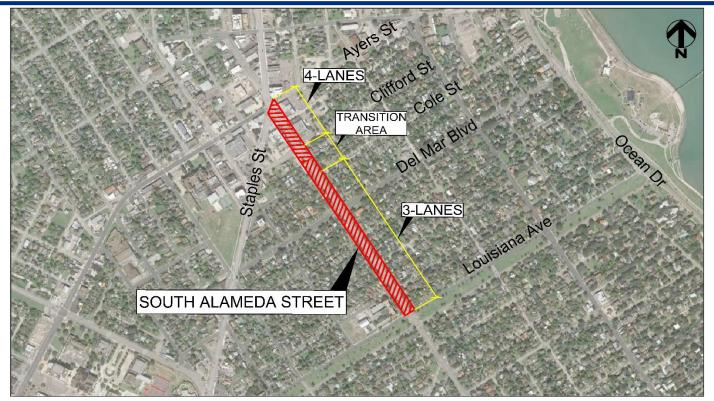






# **Project Vicinity**



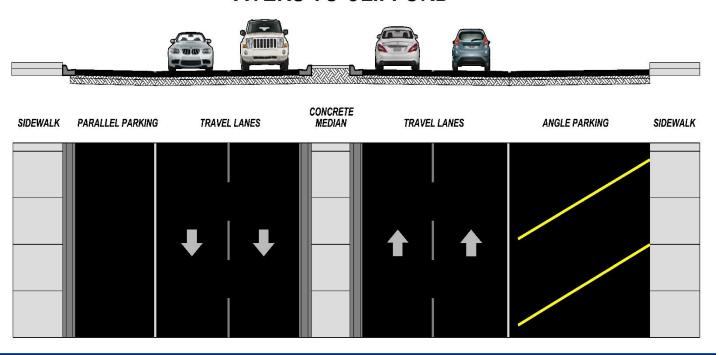




## So. Alameda Cross Sections



### **AYERS TO CLIFFORD**

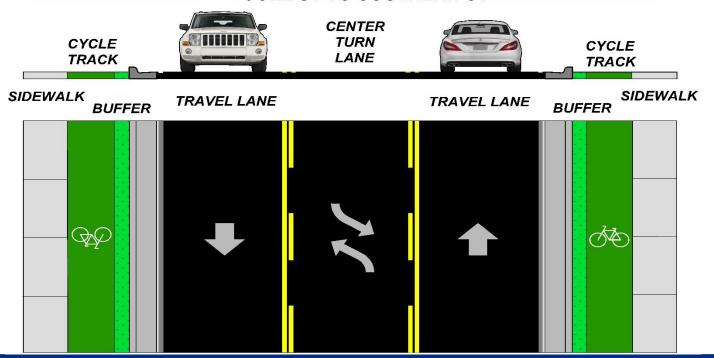




## So. Alameda Cross Sections



#### **COLE ST TO SOUTHERN ST**

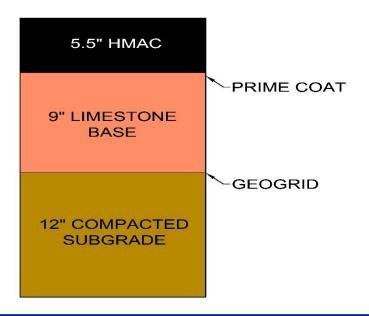




## So. Alameda Cross Sections



# HOT MIX ASPHALT CONCRETE (HMAC)





## Project Scope



The full depth reconstruction of South Alameda from Ayers to Louisiana includes:

- 4-lanes with on-street parking, center raised median and lighting near the 6-points intersection from Ayers to just past Clifford
- Reduced roadway section to 3-lanes for approx. 5-1/2 blocks beginning just before Cole and ending at Louisiana
- New curb & gutter, ADA curb-ramps, sidewalks, cycle tracks and pavement markings
- Storm water, wastewater, water and gas (gas by City crews)



# Project Schedule



2017											2018								
F	М	Α	М	J	J	Α	S	0	N	D	J	F	M	Α	М	J	J	A	
Bid/ Award		Construction																	

Construction Estimate: 480 days