Sequencing of Area Development Plans



Planning Commission Presentation April 19, 2017



Planning Districts for ADPs

PLAN CC District Name

- 1. CC Airport
- 2. Downtown
- 3. Flour Bluff
- 4. Midtown
- 5. Northwest & Northwest OCL
- 6. Padre/Mustang Island
- 7. Southside
- 8. Southside OCL (London)
- 9. Westside

Previous Planning District Name

- 1. Port/Airport/Violet
- 2. C.C. Beach & So. Cen./CBD
- 3. Flour Bluff
- 4. Southeast
- 5. Northwest
- 6. Mustang-Padre Island
- 7. Southside
- 8. London
- 9. Westside

Year of Previous Area Development Plan Adoption (Amendments)

- 1. 1992 (1995)
- 2. In Progress
- 3. **1993**
- 4. 1995
- 5. 2001
- 6. 2004 (2017)
- 7. 1989 (1995, 2000)
- 8. **1987**
- 9. 1989 (1995)



Planning Districts Map







2014 Population Estimates

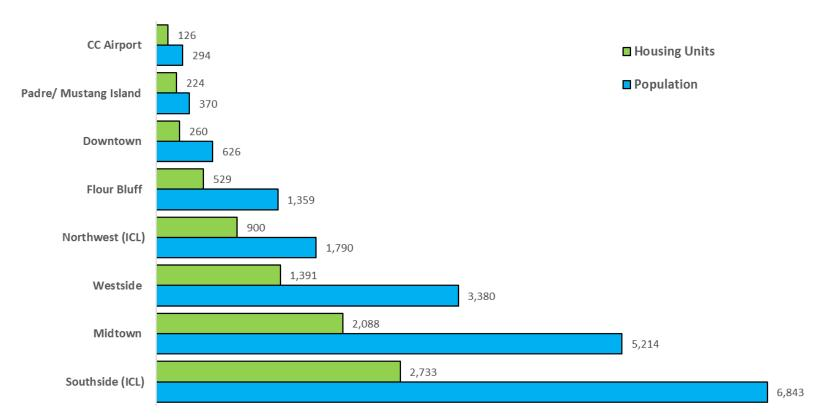
PLAN CC District Name	2014 Population	% of Total Population
Southside (ICL)	108,115	33%
Midtown	90,018	27%
Westside	54,792	17%
Northwest (ICL)	30,189	9%
Flour Bluff	22,876	7%
Downtown	10,761	3%
Padre/ Mustang Island	9,591	3%
CC Airport	3,619	1%
Southside OCL (London)	472	0.1%
Northwest OCL	685	0.2%
Total:	331,118	100%

Sources: 2014 American Community Survey. Corpus Christi Development Services Department, February 2017.



Population and Housing Growth

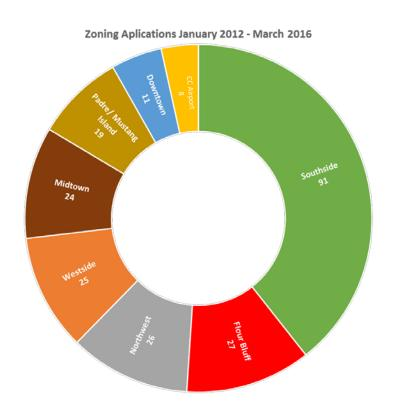
Change in Population And Housing Units by Planning District 2010-2014

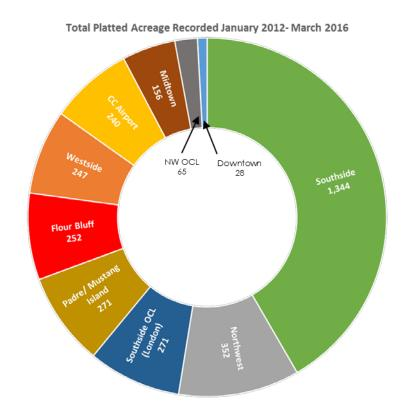


Sources: 2010 Census. 2014 American Community Survey. Corpus Christi Development Services Department, February 2017.



Zoning and Platting Applications





Note: Projects outside City limits (OCL) do not require zoning applications. Sources: Corpus Christi Development Services Department, February 2017.



Projects Affecting Planning Districts

- New Harbor Bridge: Downtown and Westside
- TxDOT 286 Extension: Westside, Southside, and London (OCL)
- Hector P. Garcia Memorial Family Health Center (Memorial Hospital):
 Westside
- Spohn Shoreline Expansion: Midtown
- Six Points Transportation Improvements: Midtown
- TAMU-CC Momentum Campus: **Midtown**
- Barisi Village: Midtown
- Del Mar South Campus: South Side
- Park Road 22 Bridge: Padre Island
- Lake Padre Development: Padre Island
- Also Consider if Planning Districts should be evaluated simultaneously
 - ex. Southside & London



Staff Work Plan Recommendation

- Southside and London ADPs
 - Funds allocated to Southside at time of Plan CC award
 - High growth area
 - Cost savings when background studies conducted concurrently
- Westside
 - Budget for FY 2017 limited to one additional single ADP
 - Westside has oldest ADP in City limits
 - Revitalization Potential
- Flour Bluff and Padre Island ADPs
 - Flour Bluff Zoning Cases
 - Active community organizations
 - Padre/Mustang resident and tourism needs
 - Cost savings when background studies conducted concurrently
- Northwest & Northwest OCL and CC Airport ADPs
- Midtown



Discussion

Planning Districts

- 1. CC Airport
- 2. Downtown
- 3. Flour Bluff
- 4. Midtown
- 5. Northwest & Northwest OCL
- 6. Padre/Mustang Island
- 7. Southside
- 8. Southside OCL (London)
- 9. Westside