

# Establishment and Implementation of Airport Zoning Commission (AZC)



Planning Commission August 9<sup>th</sup>, 2017



## Background



- 1957 Joint Airport Zoning Board (**JAZB**) is established by motion of the City and Nueces County
- 1979- City approves expanding JAZB membership to add San Patricio County
- 1980 JAZB approves the *Airport Zoning Regulations*
- 1987 JAZB approves the Military Airport Zoning Ordinance
- 1990 JAZB members term out and no members are re-appointed
- 2010 City/Airport discuss reconstituting JAZB update for *Airport Zoning Regs*
- 2011 City hires Matrix Design Group to initiate Joint Land Use Study (JLUS)
- 2012 City adopts Uniform Development Code (**UDC**) for Air Installations
- 2013 JLUS completed and identifies JAZB as a high priority zoning strategy
- 2014 City/Airport Staff Presentation to Council on implementation of Airport Zoning Commission (AZC)
- 2015 Council approves Goody Clancy/Stantec to help draft AZC documents
- 2016 Stantec completes draft AZC documents and City/Airport Staff review
- 2017 City/Airport Staff completed review and will present to stakeholders



#### **Definitions**



- <u>Air Installation Compatible Use Zones</u> (AICUZ): Program to achieve compatibility between air installations and neighboring communities. The goal is to protect the military operational capabilities as well as the health, safety and welfare of the public.
- <u>Joint Land Use Study</u> (JLUS): Collaborative planning effort that recommends strategies used to address compatibility issues and address the use of policy, planning and zoning, coordination and communication.
- <u>FAA Grant Assurance</u> (#21 Compatible Land Use): Assurance by sponsor (City) that it will adopt zoning compatible with the airport operations in its jurisdiction.
- <u>Joint Airport Zoning Board (JAZB):</u> A Board has the same power to adopt, administer, and enforce airport regulations as that given a political subdivision
- <u>Airport Zoning Commission (AZC):</u> A political subdivisions' Commission that recommends the boundaries and zoning
- <u>Control Compatible Land Use Area:</u> Area of land located outside airport boundaries and within a rectangle area were JAZB or AZC can enforce airport regulation



# **Authority for Establishing ACZ or JAZB**



- Texas Local Government Code, Chapter 241: Municipal and County Zoning Authority Around Airports "Airport Zoning Act"
  - JAZB has the same power to adopt, administer, and enforce airport hazard area zoning regulations or airport compatible land use zoning regulations as that given to a political subdivision
- AZC recommends boundaries of the zones, airport hazard area zoning regulations, and or airport compatible land use zoning regulations to the City. The City acting unilaterally can then adopt the regulations
- The political subdivision must act by resolution or ordinance in creating a JAZB or AZC
- Chapter 241 outlines composition, procedures for adopting and enforcing regulations, and options for establishing an Admin Agency and Board of Adjustment.
- Allows extraterritorial zoning in political subdivisions with populations of more than 45,000



#### **AZC** versus JAZB



#### **AZC**

- Council acts unilaterally
- Council appoints AZC members
- AZC appoints Chairman
- Council appoints Admin Agency
- Council appoints Board of Adjustment
- AZC recommends and Council adopts Airport Zoning Regulations

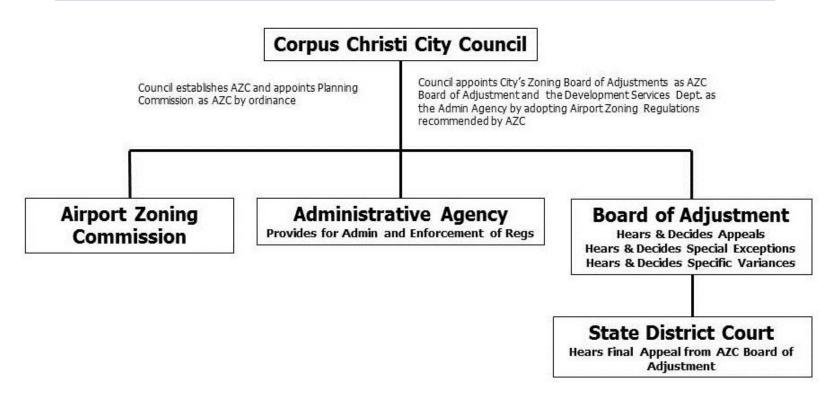
#### <u>JAZB</u>

- Two political subdivisions required
- Each political subdivision appoints two board members to JAZB
- Appointed JAZB Members select a Chairman
- JAZB appoints Admin Agency
- JAZB appoints Board of Adjustment
- JAZB adopts Airport Zoning Regulations



# **AZC Proposed Structure**







# **Airport Zoning Regulations**



# **Two Types of Zoning Regulations**

#### 1. Airport Hazard Area Zoning Regulations

- Objective is prevent the creation of an airport hazard
- The airport hazard area zoning regulations may divide an airport hazard area into zones and for each zone:
  - specify the land uses permitted;
  - regulate the type of structures; and,
  - restrict the height of structures and objects of natural growth to prevent the creation of an obstruction to flight operations or air navigation.



# **Airport Zoning Regulations**



#### 2. Airport Compatible Land Use Zoning Regulations

- Compatible Land Use means a use of land adjacent to an airport that does not
  endanger the health, safety, or welfare of the owners, occupants, or users of the
  land because of levels of noise or vibrations or the risk of personal injury or
  property damage created by the operations of the airport, including taking off
  and landing of aircraft
- The airport compatible land use zoning regulations must include a statement that the airport fulfills an essential community purpose.



# **Controlled Compatible Land Use Area**

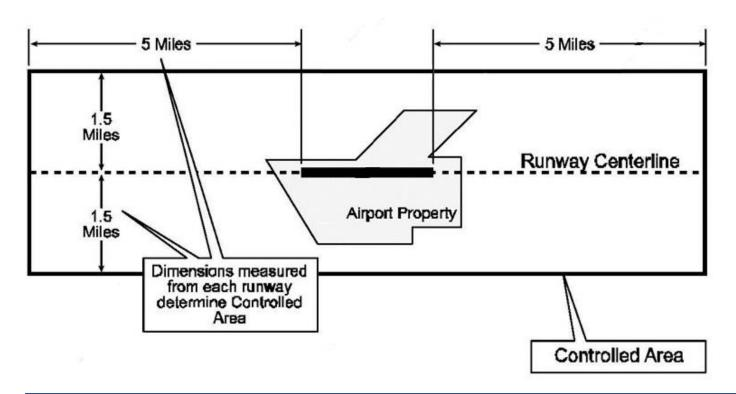


An area of land located outside airport boundaries and within a rectangle bounded by lines located no farther than 1 - 1/2 statute miles from the centerline of an instrument or primary runway and lines located no farther than 5 statute miles from each end of the paved surface of an instrument or primary runway



# **Controlled Compatible Land Use Area**

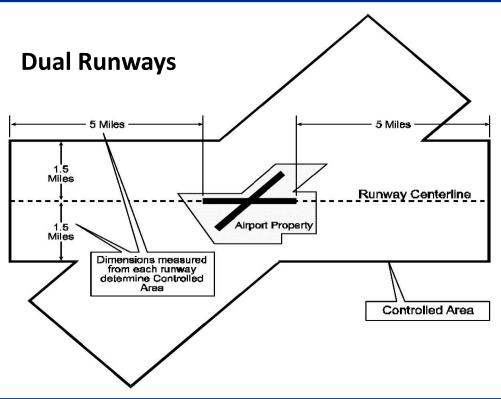


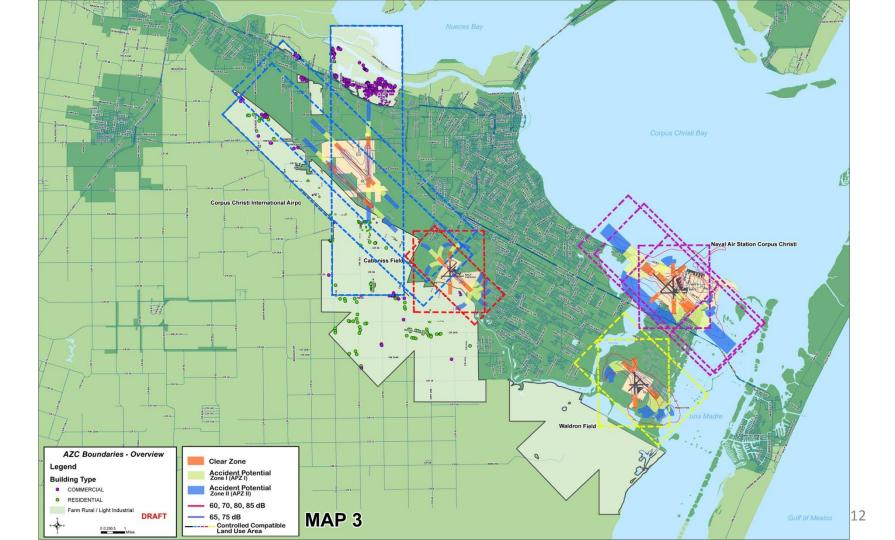




# **Controlled Compatible Land Use Area**









# **Implementation Schedule**



•	May 18th	Council Workshop Presentation
•	June 15 <sup>th</sup>	Proposed Council Workshop
•	June 21st	Presentation to Airport Board
•	June 28st	Presentation to Planning Commission/Board of Adjustment
•	July 12th	Presentation to Planning Commission/Board of Adjustment
•	August 22th	Council Presentation/First Reading on AZC Ordinance
•	August 29th	Council Second Reading on AZC Ordinance
•	September 6 <sup>th</sup>	AZC Meeting to establish Airport Zoning Regulations
•	October 4st	AZC Public Hearing on Airport Zoning Regulations
•	November 1st	AZC Preliminary Report/Public Hearing
•	November 29th	AZC vote to sent Final Report to Council
•	December 12th	Council Public Hearing/1st Reading Adopting Airport Zoning
•	January 9th	Council 2nd Reading on Adopting Airport Zoning





# Questions?