

Downtown Area Development Plan

City Council Presentation March 20, 2018



Document Updates

The following updates were made to the Downtown Area Development Plan (Exhibit A) since the September 26, 2017 Council Meeting:

- 1. The Advisory Committee is now included in the main document, rather than a separate appendix.
- 2. The description of the North Beach Redevelopment Initiative on page 12 was corrected so that the last sentence states that the work is "[underway]."
- 3. References to Type A funds have been updated to "Type A/B."
- 4. The front cover and footers have all been updated to read "October 17, 2017."



A new era for the Downtown Area

- Market-driven, action-oriented plan
- Primarily developed in 2014-2015, building upon R/UDAT, Harbor Bridge planning
- Finalized to reflect current conditions
- Key ideas are producing results





Process: communication & research

- Public & stakeholder meetings
- Real estate market and feasibility analysis
- Multi-modal transportation analysis coordinated with Harbor Bridge project
- Urban design scenarios



NOVEMBER 2014–Presentation of purpose and goals of the study with analysis of opportunities and challenges for the Downtown Areas as well as presentation of residential market potential, followed by breakout groups and report backs on DADP districts, themes, and priorities.



FEBRUARY 2015–Presentation of Draft Vision and Strategies, Office and Hotel Market, Development Economics, and Transportation findings, followed by discussion groups around the presentation topics.



issen vannet oft *Need mare ungeneess Need inandannet Stopped primitieg and tricks spipool primitieg and tricks Need a place saw to get clotheo/4



MAY 2015–Presentation of draft DADP recommendations derived from public discussions and stakeholder input to receive final comments in anticipation of creating the final DADP for Corpus Christi City Council review and approval.



2017 Community Engagement

- Advisory Committee Meetings (2)
- Stakeholder Meetings (4)
- Presentations at Community Events (4)
- July 24 Open House
- Public Survey (81)
- Planning Commission
 Presentations (2)





Vision themes

- Encourage market- driven development
- Create more housing choices
- Complete a waterfront park and trail network
- Reconnect neighborhoods
- Celebrate this unique place to live, work, learn, and play





Ten initiatives

Three categories:

Real estate reinvestment

Infrastructure

Great places for people



TIRZ #3

- Utilize TIRZ #3 to unlock market-driven development with flexible, effective options serving the different incentive needs of different projects
- 9 projects



REAL ESTATE REINVESTMENT



TIRZ #3

- Utilize TIRZ #3 to unlock marketdriven development with flexible, effective options serving the different incentive needs of different projects
- 9 projects



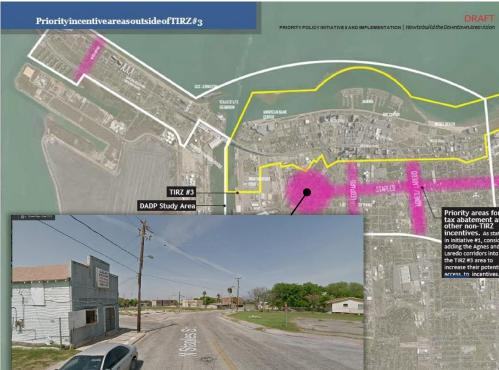
REAL ESTATE REINVESTMENT

nitiative



6.1

• Target tax abatement and other incentives to reinforce neighborhoods with new jobs and mixedincome housing





Public/private partnership

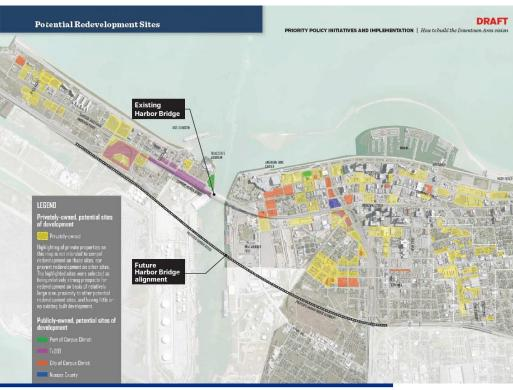
Target tax

 abatement and
 other incentives to
 reinforce
 neighborhoods with
 new jobs and mixed income housing





- Proactively encourage redevelopment of well-located underutilized properties
- Historic Nueces
 County Courthouse
 /Former Bus Station





Improve key streets, parks

- Invest in prioritized infrastructure projects in concert with private development
- Shoreline Blvd. and Water's Edge Park improvements are attracting development





Park more efficiently

- Organize parking at district scale to increase convenience and efficiency
- TIRZ #3 parking study provides new guidelines for pricing, management



INFRASTRUCTURE

initiative



Organize event traffic

- Actively manage event traffic
- Improved coordination among event sponsors & city departments is improving access



INFRASTRUCTURE

initiative



Organize event traffic

- Actively manage event traffic
- Improved coordination among event sponsors & city departments is improving access



INFRASTRUCTURE

initiative /



Re-connect streets

- Transform old Harbor Bridge infrastructure to connect districts and the bay with walkable development.
- Harbor Bridge design, Bike Mobility Plan advancing



INFRASTRUCTURE

initiative



Re-connect streets

- Transform old Harbor Bridge infrastructure to connect districts and the bay with walkable development, access
- Harbor Bridge design, Bike Mobility Plan advancing




INFRASTRUCTURE

initiative



Where Fun Happens

- Intensify destination arts and retail programming
- Marina Arts District brand launched.
 Expanded farmers/ art market, food trucks, mural program





Where Fun Happens

- Intensify destination arts and retail programming
- Marina Arts District brand launched.
 Expanded farmers/ art market, food trucks, mural program



GREAT PLACES FOR PEOPLE



Embrace the Waterfront

- Fill missing links in Corpus Christi's signature waterfront park and path network
- Marina docks, Shoreline Boulevard, and Water's Edge Park are attracting people, investment



GREAT PLACES FOR PEOPLE



Embrace the Waterfront

- Fill missing links in Corpus Christi's signature waterfront park and path network
- Marina docks, Shoreline Boulevard, and Water's Edge Park are attracting people, investment



GREAT PLACES FOR PEOPLE




Keep it Clean & Safe

- Create clean, safe, welcoming places
- Dedicated cleaning staff/ambassadors, bike patrol, volunteers





Unique Places in Corpus Christi



Marina Arts District

"Leveraging infrastructure investment and filling the gaps with live/work/learn/play"

Bayshore Neighborhood

"Connecting neighborhoods and people to the Bay and destination parks"

Uptown and Surrounding Neighborhoods "Expanding choices for housing, jobs, and transportation"



Washington-Coles

"Strengthening an established neighborhood with connected streets and housing"

Hillcrest

"Providing housing options and opportunities for current residents"

SEA District

"Promoting vibrant and accessible destinations within a walkable setting"

North Beach "Beach and attractions"



Development Guidelines

• Primary Walking Street





DANDRIDGE 2017



Development Guidelines

Flexible Access Street







DANDRIDGE 2017



Development Guidelines

Gateway Street or Boulevard









Staff and Planning Commission recommend adoption of the Downtown Area Development Plan