Urban Transportation Plan (UTP) Amendments

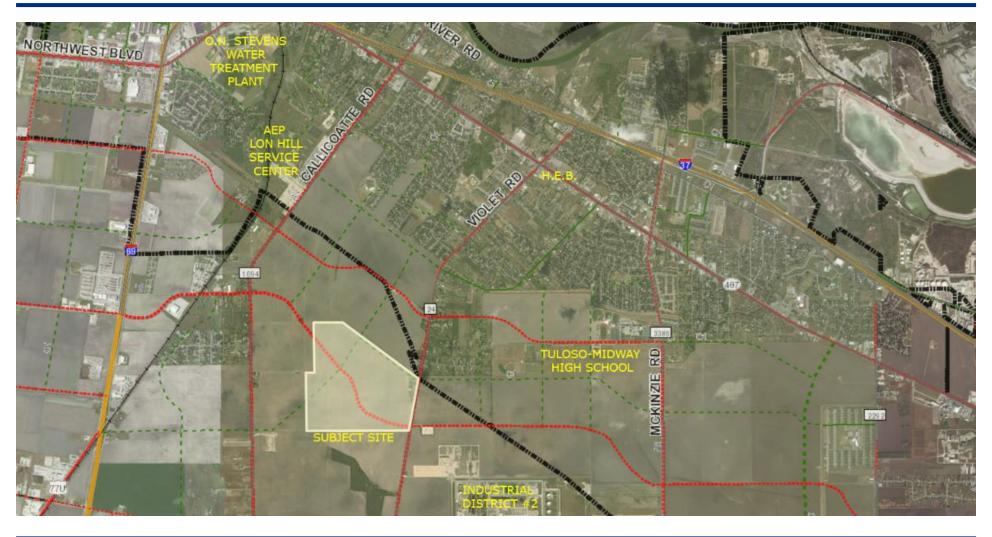
For County Road 52, County Road 48, Yellow Oak Avenue, Oregon Trail, Haven Drive



Planning Commission Presentation July 25, 2018

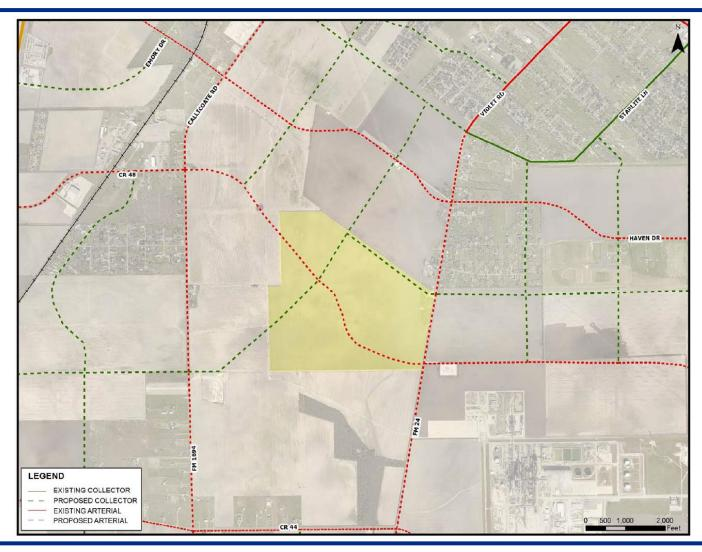


Vicinity Map with UTP





Current Area UTP Map





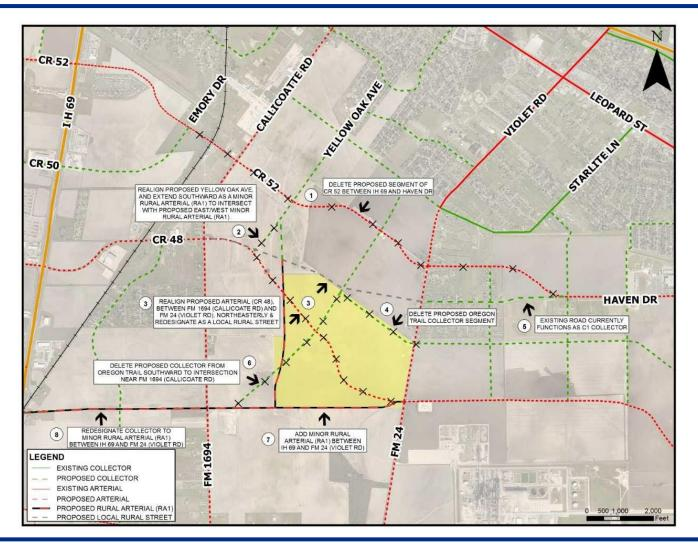
Reasons for UTP Amendment

Proposed Development by EPIC Midstream, LLC:

- ≥297.80-acre industrial facility will handle natural gas liquids from area pipelines.
- Traffic in and out of EPIC Midstream will be light.
- The developer proposed amendments to the UTP map to accommodate the proposed facility.
- Affects 5 streets on the UTP.



Proposed Amendments





Recommendation

Staff and the Transportation Advisory Commission recommend approval of the proposed amendments as presented for the following reasons:

- 1) An adequate transportation network for the future land use plan is maintained for the area's large tract industrial developments, single-family development, area parks and Tuloso-Midway High School;
- 2) The conflict of proposed CR 52 needing a costly future railway crossing is removed; and,
- A more efficient north-south and east-west traffic flow is provided with improved right-of-way dedications more closely following property boundaries.



Proposed Amendments

Current Plan

Proposed Plan

