I, DAVID L. NESBITT, A REGISTERED PROFESSIONAL LAND SURVEYOR FOR LJA ENGINEERING, INC., HAVE PREPARED THE FOREGOING MAP FROM A SURVEY MADE ON THE GROUND UNDER MY DIRECTION AND IS TRUE AND CORRECT TO THE BEST OF MY KNOWLEDGE, INFORMATION AND BELIEF; I HAVE BEEN ENGAGED UNDER CONTRACT TO SET ALL LOT AND BLOCK CORNERS AS SHOWN HEREIN AND TO COMPLETE SUCH OPERATIONS WITH DUE AND REASONABLE DILIGENCE CONSISTENT WITH SOUND PROFESSIONAL PRACTICE.

THE STATE LAND BOUNDARY FOR THIS TRACT WAS DETERMINED UNDER MY DIRECTION.

THIS THE \_\_\_\_\_ DAY OF \_\_\_\_\_, 2019.

DAVID L. NESBITT, R.P.L.S., L.S.L.S. REGISTERED PROFESSIONAL LAND SURVEYOR& LICENSED STATE LAND SURVEYOR TEXAS REGISTRATION NO. 5302

STATE OF TEXAS COUNTY OF NUECES

LKM HOMES, INC., HEREBY CERTIFIES THAT IT IS THE OWNER OF THE LANDS EMBRACED WITHIN THE BOUNDARIES OF THE FOREGOING PLAT; THAT IT HAS HAD SAID LANDS SURVEYED AND SUBDIVIDED AS SHOWN; THAT STREETS SHOWN ARE DEDICATED TO THE PUBLIC USE FOREVER; THAT EASEMENTS AS SHOWN ARE DEDICATED TO THE PUBLIC USE FOR THE INSTALLATION, OPERATION AND USE OF PUBLIC UTILITIES; AND THAT THIS MAP WAS MADE FOR THE PURPOSE OF DESCRIPTION AND DEDICATION.

THIS \_\_\_\_\_\_ DAY OF \_\_\_\_\_\_, 2019.

LKM HOMES, INC,

BY: LINDA K. MIKULENCAK, DIRECTOR

STATE OF TEXAS COUNTY OF NUECES

BEFORE ME, THE UNDERSIGNED AUTHORITY, ON THIS DAY PERSONALLY APPEARED LINDA K. MIKULENCAK, DIRECTOR OF LKM HOMES, INC., KNOWN TO ME TO BE THE PERSON WHOSE NAME IS SUBSCRIBED TO THE FOREGOING INSTRUMENT AND ACKNOWLEDGED TO ME THAT SHE EXECUTED THE SAME FOR THE PURPOSES AND CONSIDERATIONS THEREIN EXPRESSED AND IN THE CAPACITY THEREIN AND HEREIN STATED, AND AS THE ACT AND DEED OF SAID CORPORATION.

GIVEN UNDER MY HAND AND SEAL OF OFFICE, THIS \_\_\_\_\_ DAY OF \_, 2019.

NOTARY PUBLIC IN AND FOR THE STATE OF TEXAS

### STATE OF TEXAS COUNTY NUECES

THIS FINAL PLAT OF THE HEREIN DESCRIBED PROPERTY WAS APPROVED BY THE DEPARTMENT SERVICES OF THE CITY OF CORPUS CHRISTI, TEXAS.

THIS THE \_\_\_\_\_ DAY OF \_\_\_\_\_, 2019.

GABRIEL HINOJOSA, P.E. DEVELOPMENT SERVICES ENGINEER

### STATE OF TEXAS COUNTY NUECES

THIS FINAL PLAT OF THE HEREIN DESCRIBED PROPERTY WAS APPROVED ON BEHALF OF THE CITY OF CORPUS CHRISTI, TEXAS BY THE PLANNING COMMISSION.

THIS THE \_\_\_\_\_ DAY OF \_\_\_\_\_, 2019.

CARL CRULL CHAIRMAN

NINA NIXON-MENDEZ, FAICP SECRETARY

STATE OF TEXAS COUNTY OF NUECES

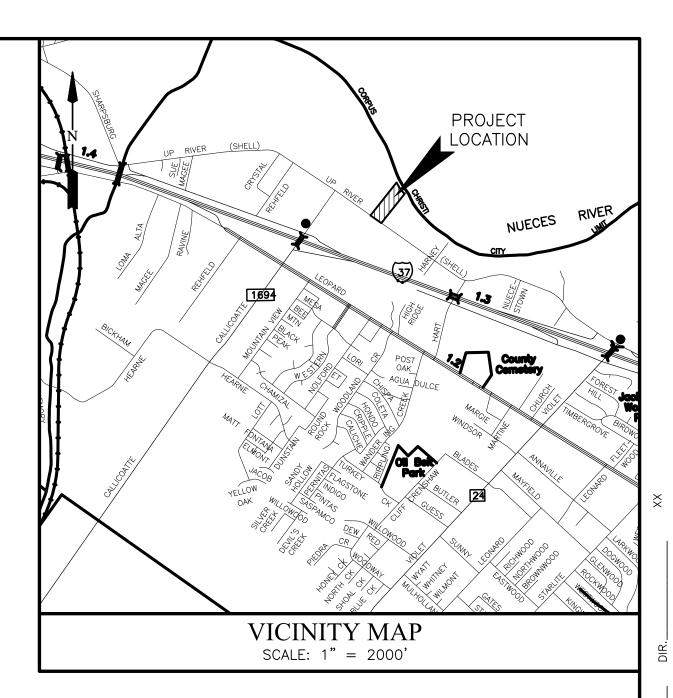
I, KARA SANDS, CLERK (	F THE COUNTY COURT	IN AND FOR	SAID C
THAT THE FOREGOING IN	STRUMENT DATED THE	, DA	Y OF
WITH ITS CERTIFICATE OF	AUTHENTICATION WAS	FILED FOR R	ECORD I
DAY OF	2019, AT	0'(	CLOCK _
THE DAY OF			
COUNTY IN VOLUME	, PAGE	·,	MAP RE

WITNESS MY HAND AND SEAL OF THE COUNTY COURT, IN AND FOR SAID COUNTY, AT OFFICE IN CORPUS CHRISTI, TEXAS, THE DAY AND YEAR LAST WRITTEN.

NO. \_\_\_\_\_ \_\_\_\_\_\_ FILED FOR RECORD AT \_\_\_\_\_\_ O'CLOCK \_\_\_\_\_.M. \_\_\_\_\_\_ 2019.

KARA SANDS, COUNTY CLERK NUECES COUNTY, TEXAS

BY: DEPUTY



COUNTY, DO HEREBY CERTIFY \_\_\_\_\_ 2019, IN MY OFFICE THE \_\_\_\_\_, \_\_\_\_.M., AND DUINY 255

O'CLOCK \_\_\_\_.M., IN SAID ECORDS.

PLAT OF

# MIKULENCAK ACREAGE BLOCK 1, LOT 1

A SUBDIVISION OF 5.21 ACRES OF LAND SITUATED IN THE GREGORIO FARIAS GRANT, ABSTRACT 592, CITY OF CORPUS CHRISTI, NUÈCES COUNTY, TEXAS.

AUGUST 30, 2019

JOB NO. 2753-0001.310

**ENGINEER:** 

LJA Engineering, Inc. 2929 Briarpark Drive Suite 600 Houston, Texas 77042

Phone 713.953.5200 Fax 713.953.5026 FRN - F-1386 COORD

CHECK:

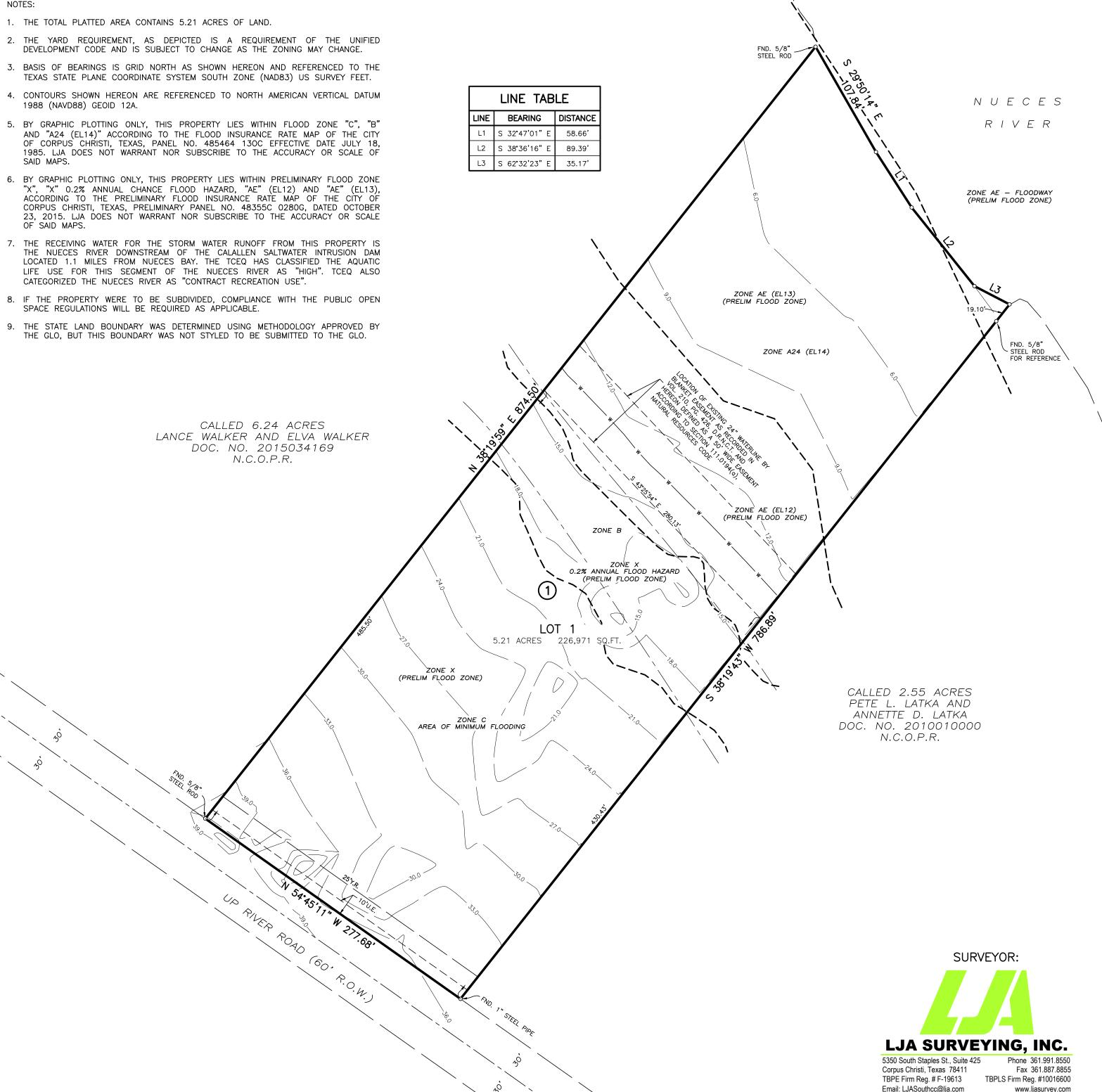
MYLAR

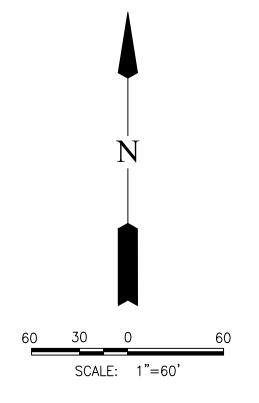
SHEET 1 OF 2



### NOTES:

- 1. THE TOTAL PLATTED AREA CONTAINS 5.21 ACRES OF LAND.
- DEVELOPMENT CODE AND IS SUBJECT TO CHANGE AS THE ZONING MAY CHANGE.
- TEXAS STATE PLANE COORDINATE SYSTEM SOUTH ZONE (NAD83) US SURVEY FEET.
- 4. CONTOURS SHOWN HEREON ARE REFERENCED TO NORTH AMERICAN VERTICAL DATUM 1988 (NAVD88) GEOID 12A.
- SAID MAPS.
- "X", "X" 0.2% ANNUAL CHANCE FLOOD HAZARD, "AE" (EL12) AND "AE" (EL13), ACCORDING TO THE PRELIMINARY FLOOD INSURANCE RATE MAP OF THE CITY OF CORPUS CHRISTI, TEXAS, PRELIMINARY PANEL NO. 48355C 0280G, DATED OCTOBER 23, 2015. LJA DOES NOT WARRANT NOR SUBSCRIBE TO THE ACCURACY OR SCALE
- 7. THE RECEIVING WATER FOR THE STORM WATER RUNOFF FROM THIS PROPERTY IS THE NUECES RIVER DOWNSTREAM OF THE CALALLEN SALTWATER INTRUSION DAM LOCATED 1.1 MILES FROM NUECES BAY. THE TCEQ HAS CLASSIFIED THE AQUATIC LIFE USE FOR THIS SEGMENT OF THE NUECES RIVER AS "HIGH". TCEQ ALSO CATEGORIZED THE NUECES RIVER AS "CONTRACT RECREATION USE".
- SPACE REGULATIONS WILL BE REQUIRED AS APPLICABLE.





LEGEND	)
--------	---

Y.R.	INDICATES	YARD REQUIREMENT
D.E.	INDICATES	DRAINAGE EASEMENT
U.E.	INDICATES	UTILITY EASEMENT
S.S.E.	INDICATES	SANITARY SEWER EASEMENT
STM.S.E.	INDICATES	STORM SEWER EASEMENT
W.L.E.	INDICATES	WATER LINE EASEMENT
W.M.E.	INDICATES	WATER METER EASEMENT
N.C.D.R.	INDICATES	NUECES COUNTY DEED RECORDS
N.C.M.R.	INDICATES	NUECES COUNTY MAP RECORDS
N.C.C.F.	INDICATES	NUECES COUNTY CLERK FILE
N.C.O.P.R.	INDICATES	NUECES COUNTY OFFICIAL PUBLIC RECORDS
DOC. NO.	INDICATES	DOCUMENT NUMBER
	INDICATES	PRELIMINARY FLOOD ZONE LINE
	INDICATES	EFFECTIVE FLOOD ZONE LINE

PLAT OF

## MIKULENCAK ACREAGE BLOCK 1, LOT 1

A SUBDIVISION OF 5.21 ACRES OF LAND SITUATED IN THE GREGORIO FARIAS GRANT, ABSTRACT 592, CITY OF CORPUS CHRISTI, NUECES COUNTY, TEXAS.

AUGUST 30, 2019

JOB NO. 2753-0001.310

ENGINEER:

LJA Engineering, Inc. 2929 Briarpark Drive Suite 600 Houston, Texas 77042

Phone 713.953.5200 Fax 713.953.5026 FRN - F-1386 ×

∖

Email: LJASouthcc@lja.com

www.ljasurvey.com

SHEET 2 OF 2